

Village of Firth Firth, Nebraska

August 6, 2019





ACRONYMS AND ABBREVIATIONS

| ACS | American Community Survey |
|-----|--------------------------------------|
| ETJ | Extraterritorial Zoning Jurisdiction |
| MSA | Metropolitan Statistical Area |
| NRS | Nebraska Revised Statute |
| SFH | Single-Family Home |

018-2559 i

TABLE OF CONTENTS

| Acknowledgements | vi |
|---|----|
| Comprehesive Plan Defined | 1 |
| Action Items | 2 |
| 1.0 Building the Plan | 3 |
| 1.1 Jurisdiction of the Plan | 3 |
| 1.2 Decision to Plan | 5 |
| 2.0 Demographic and Economic projections | 6 |
| Lincoln Metropolitan Statistical Area | 6 |
| 2.1 Population Projections | 7 |
| 2.2 Economic Projections | 13 |
| 2.3 Population and Economic Projections-Key Takeaways | 15 |
| 3.0 Transportation Routes and Facilities | 16 |
| 3.1 Routes | 16 |
| 3.2 Local Facilities | 19 |
| 3.3 Future Roadway Plan | 22 |
| 3.4 Transportation-Key Takeaways | 24 |
| 4.0 Present and Projected Community Facilities | 25 |
| 4.1 Public Input | 25 |
| 4.2 Public Lands and Buildings | 26 |
| 4.3 Water and Wastewater Facilities | 28 |
| 4.4 Parks | 32 |
| 4.5 Community Facilities – Key Takeaways | 34 |
| 5.0 Land Use and Annexation | 36 |
| 5.1 Existing Land Use | 36 |
| 5.2 Condition and Status of Structures | 41 |
| 5.3 Public Input | 43 |
| 5.4 Future Land Use Map | 46 |
| 5.5 Future Land Uses – Subuses | 49 |

| 5.6 Rationale Behind the Proposed FLU Map | 49 |
|---|----|
| 5.7 Amendments to the Future Land Use Map | 50 |
| 5.8 Annexation | 50 |
| Reference List | 51 |

018-2559

LIST OF FIGURES

| Figure 2.2. Lincoln MSA Annual Growth Rate |
|---|
| Figure 2.4. Firth Population Projection |
| Figure 2.5. Firth Age Cohorts |
| Figure 2.6. Firth Median Age |
| Figure 2.7. Net Taxable Sale Lancaster County Communities |
| Figure 2.8. Average Weekly Wage |
| Figure 2.9. Household Incomes, Firth, Lincoln, MSA, and Nebraska |
| Figure 3.1. Lincoln South Beltway |
| Figure 3.2. Satisfaction with Local Transportation Routes |
| Figure 4.1. Satisfaction with Community Facilities and Services. 25 Figure 5.1. Existing Land Use by Number of Lots. 37 Figure 5.2. Existing Land Use by Number of Acres 38 Figure 5.3. Satisfaction with Community Appearance 47 Figure 5.4. Most Important Community Values. 43 Figure 5.5. Housing Options. 44 Figure 5.6. Commuting Destinations 45 |
| Figure 4.1. Satisfaction with Community Facilities and Services. 25 Figure 5.1. Existing Land Use by Number of Lots. 37 Figure 5.2. Existing Land Use by Number of Acres 38 Figure 5.3. Satisfaction with Community Appearance 47 Figure 5.4. Most Important Community Values. 43 Figure 5.5. Housing Options. 44 Figure 5.6. Commuting Destinations 45 |
| Figure 5.1. Existing Land Use by Number of Lots |
| Figure 5.3. Satisfaction with Community Appearance |
| Figure 5.4. Most Important Community Values |
| Figure 5.5. Housing Options45 Figure 5.6. Commuting Destinations45 |
| Figure 5.6. Commuting Destinations45 |
| |
| |
| |
| LIST OF TABLES |
| Table 2.1. Historic Population Trends, Firth and all MSA Communities |
| Table 2.2. 2019 Calculated Population |
| Table 2.3a. Lincoln MSA Annual Growth Rate |
| Table 2.3b. Firth Annual Growth Rate |
| Table 2.3c. Projected Growth Based on New Residential Building Permits |
| Table 4.1. Village of Firth Water Consumption28 |
| |
| Table 5.1. Existing Land Use by Number of Lots36 |

018-2559 iv

LIST OF MAPS

| Map 1.1. Village of Firth Corporate Boundary and Zoning Jurisdiction | 4 |
|--|----|
| Map 2.1. Lincoln Metropolitan Statistical Area | 6 |
| Map 3.1. Major and Local Routes | 18 |
| Map 3.2. Presences of Sidewalks. | 20 |
| Map 3.3. Future Roadway Plan | 23 |
| Map 4.1. Publicly Owned Lands and Buildings | 27 |
| Map 4.2. Water and Sanitary Sewer Systems. | 29 |
| Map 4.2.a Sanitary Sewer System. | 30 |
| Map 4.2.b Water System | 31 |
| Map 4.3. Access to Parks. | 33 |
| Map 5.1. Firth Village Existing Land Use | 39 |
| Map 5.2. Firth 1-Mile Existing Land Use | 40 |
| Map 5.3. Condition and Status of Structures. | 42 |
| Map 5.4. Firth Village Future Land Use Map. | 47 |
| Map 5.5. Firth 1-Mile Future Land Use Map. | |

LIST OF APPENDICES

Appendix A South 68th Street Operations and Safety Study Appendix B Public Involvement and the Planning Process

ACKNOWLEDGEMENTS

The 2019 Firth Comprehensive Plan as well as the 2018 Firth Housing Study were completed through the input of local residents, leaders, and professionals and was funded by Nebraska Investment Finance Authority. The two reports were complete concurrently.

Village Board of Trustees

David Hobelman – Chairman Amanda Eisenhauer Jason Cooper Brian Flood Craig Middle

Village Planning Commission

Kristin Draper – Chairperson Jennifer Durow – ETJ Representative John Jennings Sharon Ohmberger John Vik Kami Beaty – Alternate

Village Staff

Dave Hansmeyer – Village Maintenance Jill Hoefler – Village Clerk Mike Hoefler – Village Treasurer

Consultant Team

Bobbi Pettit, AICP, Planner/Project Manager, FIVE RULE Rural Planning Emily Bausch, Economic Development, Olsson

018-2559 vi

COMPREHESIVE PLAN DEFINED

Responsibility to Plan

According to Nebraska Revised Statutes (NRS) § 19-901(1), municipal governments in Nebraska are granted the authority to regulate land use within their jurisdictions.

For the purpose of promoting health, safety, morals, or the general welfare of the community, the legislative bodies in cities of the first and second class and in villages may adopt zoning regulations that restrict the height, number of stories, and size of buildings and other structures; the percentage of lot that may be occupied; the size of yards, courts, and other open spaces; the density of population; and the location and use of buildings, structures, and land for trade, industry, residence, or other purposes.

Authority to Plan

NRS § 19-901(2) explains that zoning regulations may not be adopted until a comprehensive plan has been completed, recommended by the planning commission and adopted by the village board.

Such powers shall be exercised only after the municipal legislative body had established a planning commission, received from its planning commission a recommended comprehensive development plan as defined in section 19-903, adopted such comprehensive development plan, and received the specific recommendation of the planning commission on the adoption or amendment of zoning regulations. The planning commission shall make a preliminary report and hold public hearings on its recommendations regarding the adoption or repeal of the comprehensive development plan and zoning regulations and shall hold public hearings thereon before submitting its final report to the legislative body. Amendments to the comprehensive plan or zoning regulations shall be considered at public hearings before submitting regulations to the public body.

Action Items

Planning Commission Public HearingA public hearing regarding the recommendation

A public hearing regarding the recommendation of this comprehensive plan was held by the Village of Firth Planning Commission on _______,2019:

Planning Commission Recommendation

The Village of Firth Planning Commission recommended adoption of this comprehensive plan on ______, 2019:

Village Board Public Hearing

A public hearing regarding the adoption of this comprehensive plan was held by the Village of Firth Board of Trustees on ______, 2019:

Ordinance Passage

The Village of Firth Board of Trustees adopted Ordinance No. ____ of this comprehensive plan on _____, 2019:

1.0 BUILDING THE PLAN

The Village of Firth Comprehensive Plan is organized into chapters based upon the guidance and requirements listed within NRS § 19-903:

The regulations and restrictions authorized by NRS § sections 19-901 to 19-915 shall be in accordance with a comprehensive development plan which shall consist of both graphic and textual material and shall be designed to accommodate anticipated long-range future growth which shall be based upon documented population and economic projections. The comprehensive development plan shall, among other possible elements, include:

- A land-use element which designates the proposed general distributions, general location, and extent of the uses of land for agriculture, housing, commerce, industry, recreation, education, public buildings and lands, and other categories of public and private use of land;
- 2) The general location, character, and extent of existing and proposed major roads, streets, and highways, and air and other **transportation routes and facilities**;
- 3) The general location, type, capacity, and area served of **present and projected or needed community facilities** including recreation facilities, schools, libraries, other public buildings, and public utilities and services;
- 4) When a new comprehensive plan or a full update to an existing comprehensive plan is developed on or after July 15, 2010, but not later than January 1, 2015, an **energy element** which: Assesses energy infrastructure and energy use by sector, including residential, commercial, and industrial sectors; evaluates utilization of renewable energy sources; and promotes energy conservation measures that benefit the community. This subdivision shall not apply to villages; and
- 5) Annexation
 - a) When next amended after January 1, 1995, an identification of sanitary and improvement districts, subdivisions, industrial tracts, commercial tracts, and other discrete developed areas which are or in the future may be appropriate subjects for annexation and
 - b) A general review of the standards and qualifications that should be met to enable the municipality to undertake **annexation** of such areas. Failure of the plan to identify subjects for annexation or to set out standards or qualifications for annexation shall not serve as the basis for any challenge to the validity of an annexation ordinance

1.1 Jurisdiction of the Plan

In accordance with NRS §17-1001(1), the geographical area covered by the Village of Firth Comprehensive Plan includes all land within a 1-mile area encompassing the village as shown in Map 1.1.

"...the extraterritorial zoning jurisdiction of a city of the second class or village shall consist of the unincorporated area one mile beyond and adjacent to its corporate boundaries."

Map 1.1. Village of Firth Corporate Boundary and Zoning Jurisdiction



1.2 Decision to Plan

By creating and adopting this comprehensive plan, the Village of Firth Board of Trustees and the Village of Firth Planning Commission are choosing to actively envision, work toward, and create a healthy and vibrant community that protects the legacy of past residents, creates a thriving community for current residents, and preserves the natural and built environment for future residents.

Someone is sitting in the shade today because someone planted a tree a long time ago.

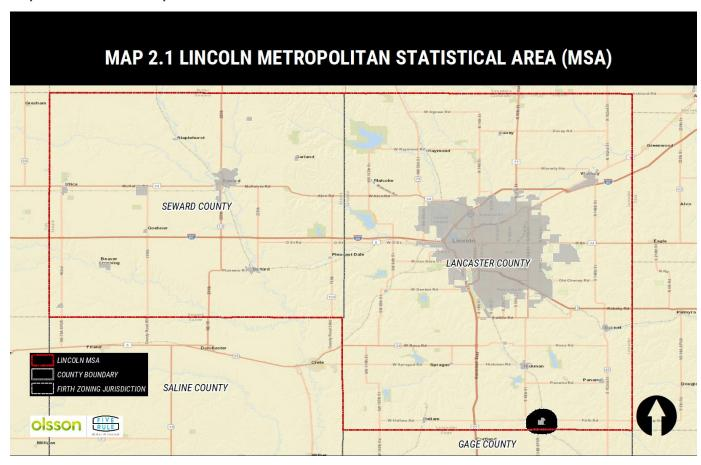
~Warren Buffett

2.0 DEMOGRAPHIC AND ECONOMIC PROJECTIONS

Lincoln Metropolitan Statistical Area

The primary source of demographic and economic information was provided by the United States Census Bureau. The Village of Firth is located within the Lincoln metropolitan statistical area (MSA) as shown in Map 2.1. Growth trends for all towns within the MSA provide insight as to what has taken place within Firth and what the village can expect for regional and local growth.

Map 2.1. Lincoln Metropolitan Statistical Area.



2.1 Population Projections

The most recent population estimate for the Village of Firth was provided by the U.S. Census Bureau American Community Survey (ACS) 2013-2017. Table 2.1 shows the population in Firth and the MSA from 1900-2018.

Table 2.1. Historic Population Trends, Firth and all MSA Communities (ACS 2017).

| | 1900 | 1910 | 1920 | 1930 | 1940 | 1950 | 1960 | 1970 | 1980 | 1990 | 2000 | 2010 | 2018 |
|--------------------|--------|--------|--------|--------|--------|--------|---------|---------|---------|---------|---------|---------|---------|
| LINCOLN | 40,169 | 43,973 | 54,948 | 75,933 | 81,984 | 98,884 | 128,521 | 149,518 | 171,932 | 193,408 | 225,581 | 258,379 | 284,736 |
| SEWARD | 1,970 | 2,106 | 2,368 | 2,737 | 2,816 | 3,154 | 4,208 | 5,294 | 5,713 | 5,875 | 6,319 | 6,964 | 7,181 |
| WAVERLY | 266 | 297 | 334 | 315 | 306 | 210 | 511 | 1,152 | 1,726 | 1,869 | 2,448 | 3,277 | 3,838 |
| HICKMAN | 382 | 388 | 380 | 302 | 320 | 279 | 288 | 415 | 687 | 1,081 | 1,111 | 1,657 | 2,221 |
| MILFORD | 542 | 716 | 792 | 832 | 759 | 951 | 1,462 | 1,846 | 2,108 | 1,946 | 2,070 | 2,090 | 2,080 |
| BENNET | | 457 | 473 | 428 | 412 | 396 | 381 | 489 | 523 | 544 | 570 | 719 | 892 |
| UTICA | 487 | 520 | 571 | 566 | 539 | 550 | 564 | 602 | 689 | 727 | 844 | 861 | 836 |
| FIRTH | 322 | 323 | 245 | 277 | 328 | 384 | 471 | 564 | 590 | 476 | 574 | 591 | 621 |
| BEAVER CROSSING | 359 | 542 | 543 | 522 | 550 | 425 | 439 | 400 | 458 | 448 | 457 | 403 | 409 |
| MALCOLM | | | 125 | 121 | 121 | 93 | 116 | 132 | 355 | 377 | 413 | 382 | 399 |
| ROCA | 177 | 127 | 133 | 107 | 127 | 105 | 123 | 118 | 130 | 87 | 220 | 220 | 290 |
| PANAMA | | 230 | 210 | 198 | 174 | 168 | 155 | 153 | 160 | 208 | 253 | 256 | 281 |
| HALLAM | 168 | 212 | 193 | 168 | 172 | 264 | 280 | 290 | 309 | 276 | 213 | 214 | 240 |
| STAPLEHURST | 211 | 228 | 235 | 254 | 234 | 224 | 240 | 227 | 306 | 282 | 270 | 242 | 233 |
| GARLAND | 228 | 205 | 184 | 198 | 244 | 257 | 247 | 247 | 216 | 248 | 247 | 216 | 216 |
| PLEASANT DALE | | 257 | 221 | 138 | 140 | 163 | 190 | 258 | 159 | 254 | 245 | 205 | 210 |
| DENTON | | | 145 | 114 | 126 | 101 | 94 | 151 | 164 | 161 | 189 | 190 | 204 |
| BEE | | 207 | 228 | 205 | 205 | 160 | 149 | 156 | 192 | 209 | 223 | 191 | 187 |
| RAYMOND | 200 | 236 | 249 | 205 | 199 | 196 | 223 | 187 | 179 | 164 | 186 | 167 | 183 |
| DAVEY | | | 123 | 154 | 125 | 112 | 121 | 163 | 190 | 160 | 152 | 154 | 156 |
| GOEHNER | 150 | 126 | 125 | 67 | 106 | 113 | 165 | 192 | 186 | 154 | 186 | 154 | 155 |
| SPRAGUE | | | 112 | 135 | 121 | 110 | 120 | 119 | 168 | 158 | 146 | 142 | 151 |
| CORDOVA | 149 | 201 | 205 | 195 | 188 | 147 | 152 | 141 | 129 | 147 | 127 | 137 | 132 |
| TAMORA | | | 200 | | | | | | 50 | 51 | 96 | 58 | |
| WALTON | | | | | | | | | | | | 306 | |
| YANKEE HILL | | | | | | | | | | | | 292 | |

The data contained in Table 2.2 includes the ACS estimate data compiled from January 1, 2013, through December 31, 2017; the ACS most likely did not include residents who built new homes in Firth in 2017 and 2018. Therefore, new residential permits have been considered and added to the ACS population estimate in order to get a more accurate population count for Firth. Table 2.3a shows the annual growth rate in the Lincoln MSA and Table 2.3b shows the annual growth rate in the Village of Firth.

Table 2.2. 2019 Calculated Population (FIVE RULE 2019).

| FIRTH AVERAGE HOUSHEHOLD SIZE (ACS 2017) | 2.6 |
|--|-------|
| 2017 NEW RESIDENTIAL PERMITS | 17 |
| PROJECTED INCREASE OF RESIDENTS BY 2020 (HOUSEHOLD SIZE x NEW RESIDENTIAL PERMITS) | 44.2 |
| ACS ESTIMATED POPULATION OF FIRTH IN 2018 | 577 |
| 2019 CALCULATED POPULATION (ACS DATA+BUILDING PERMIT DATA) | 621.2 |

Table 2.3a. Lincoln MSA Annual Growth Rate (ACS 2017).

| Year | 1910 | 1920 | 1930 | 1940 | 1950 | 1960 | 1970 | 1980 | 1990 | 2000 | 2010 | 2018 |
|------|------|------|------|------|------|------|------|------|------|------|------|------|
| % | 1.22 | 2.34 | 3.29 | 0.73 | 1.90 | 2.96 | 1.69 | 1.51 | 1.17 | 1.62 | 1.45 | 0.98 |

Table 2.3b. Firth Annual Growth Rate (ACS 2017.)

| Year | 1910 | 1920 | 1930 | 1940 | 1950 | 1960 | 1970 | 1980 | 1990 | 2000 | 2010 | 2018 |
|------|------|-------|------|------|------|------|------|------|-------|------|------|-------|
| % | 0.03 | -2.41 | 1.31 | 1.84 | 1.71 | 2.27 | 1.97 | 0.46 | -1.93 | 2.06 | 0.30 | -0.24 |

Table 2.3c. Projected Growth Based on New Residential Building Permits (Village of Firth 2018).

| FIRTH AVERAGE HOUSHEHOLD SIZE (ACS 2017) | 2.6 |
|---|------|
| 2016-2018 RESIDENTIAL BUILDING PERMITS | 17 |
| PROJECTED INCREASE (%) OF RESIDENTS BY 2020 | 44.2 |

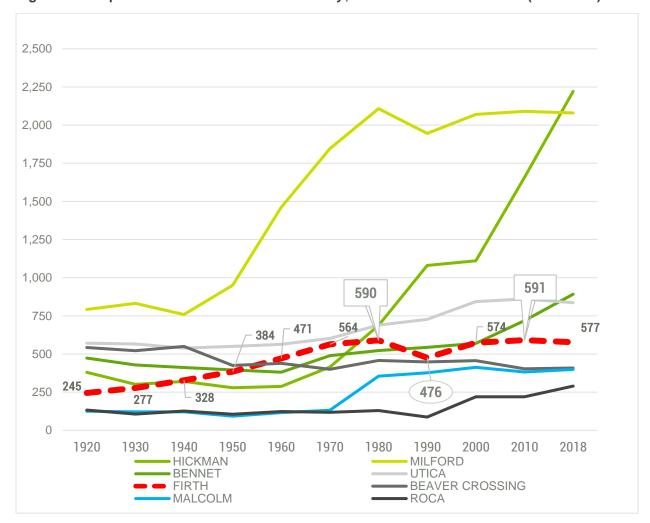


Figure 2.1. Population Growth Over Past Century; Select MSA Communities (ACS 2017).

Figure 2.1 shows the growth trend of small cities and villages in the MSA with populations of fewer than 2,000. In the 1960s and 1970s, the City of Milford saw a dramatic increase in population, while the City of Hickman has seen a dramatic increase that began in 2000. The remaining communities have either held steady or experienced slight increases in population. This suggests that the Lincoln MSA is growing, with some communities growing faster than others. Figure 2.2 shows the growth rate percentage for the Lincoln MSA from 1930 to 2018 and figure 2.3 shows the growth rate percentage of Village of Firth from 1930 to 2018.

Figure 2.2. Lincoln Metropolitan Statistical Area (MSA) Annual Growth Rate (FIVE RULE 2019).

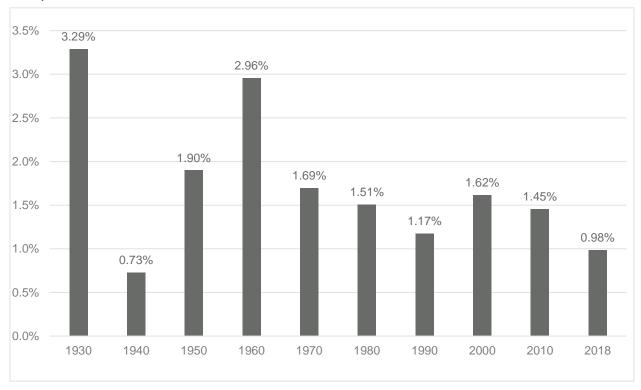


Figure 2.3. Firth Annual Growth Rate (FIVE RULE 2019).



Since 1930, the village has experienced a positive growth rate for every decade, except the 1990s. The Lincoln MSA has a growth rate of more than 1 percent. Figure 2.4 shows the growth rate and future projection for the Village of Firth.

Figure 2.4 is a prediction of what could happen to the size of Firth if nothing changes and history simply repeats itself over the next 30 years. Should the same trend take place, the village would see an increase of approximately 120 residents by 2050.

When taking household size into consideration, the village would need roughly 46 new housing units to accommodate that growth in population. If the 17 building permits that were issued in 2017 are taken into consideration, 29 new housing units would be needed to accommodate the predicted population growth. Assuming the new housing subdivision, Northridge, will complete additional phases, the village should plan for continued residential growth beyond the projection provided in this chart. This chart should be used as consideration for the minimum amount of growth the village should be prepared to accommodate. Based upon this projected growth pattern, the Village of Firth could eventually become a second-class city after it surpasses a population of 800 residents.

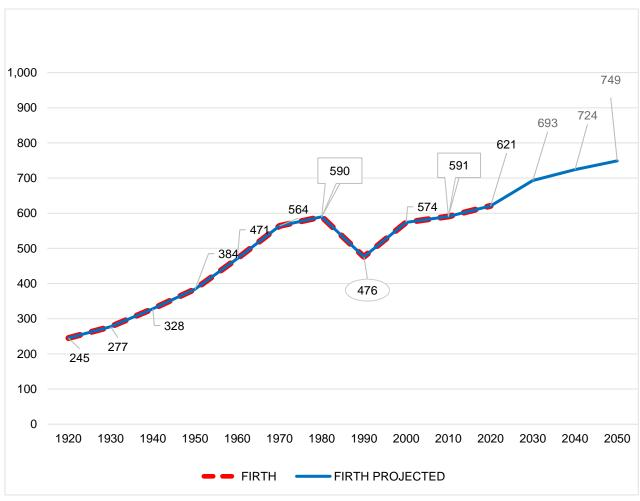


Figure 2.4. Firth Population Projection (FIVE RULE 2019)

A consistent increase in households will steadily build the demand for services to meet the daily needs of the growing number of residents. Adding services could improve the quality of life for Firth residents by reducing trips to and from outside communities and providing more economic activity and tax revenue for the village. Figure 2.5 shows the proportion of children and infants

under 4 years has decreased in the last four years, along with children between the ages of 10 and 14. Adults aged 30-34 years have consistently accounted for slightly less than 10 percent of the population, which would explain the median age of the community moving from people in their 20's to people in their 30's as seen in Figure 2.6.

The percentage of 50- to 54-year-old adults has doubled since 2009. Adults older than 55 have not accounted for more than 3 percent of the total population in the past 10 years. Overall, the largest proportion of age ranges are children aged 5-14 and adults aged 25-39. These proportions suggest that the type of housing most desired in Firth will be homes that accommodate parents in their working years with children in their school-aged years. Adults aged 50-54, if they stay in Firth, will increase the future housing demand for retirees.

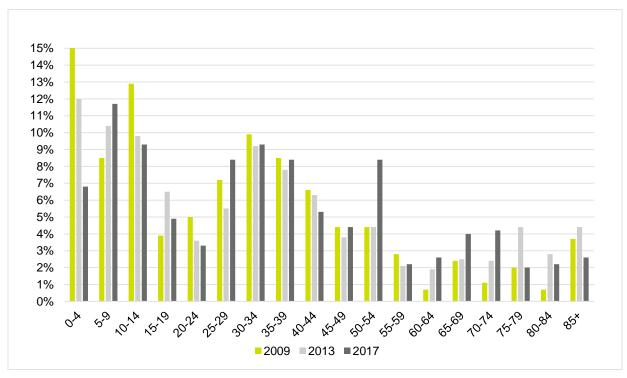


Figure 2.5. Firth Age Cohorts (ACS 2017).

The current median age in Firth is 33.6 years old. The median age has increased from 28.7 years old to 33.6 years old since 2009. Figure 2.6 show the increase in median age in Firth from 2009 to 2017.

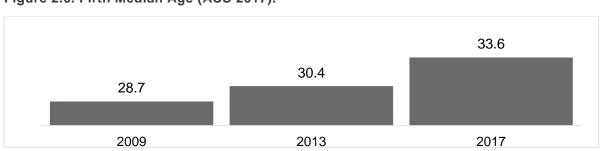
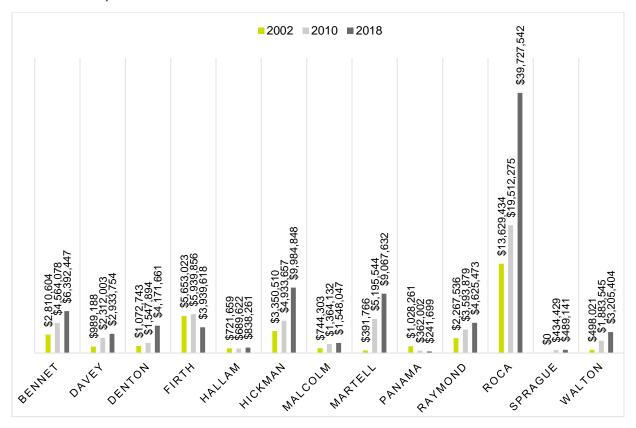


Figure 2.6. Firth Median Age (ACS 2017).

2.2 Economic Projections

Figures 2.7, 2.8 and 2.9 suggest that incomes in Firth are strong; however, residents are most likely spending their money outside of Firth, likely in nearby communities. Even though Firth residents are spending their dollars in neighboring communities, neighboring residents are not spending their dollars in Firth.

Figure 2.7. Net Taxable Sale Lancaster County Communities (Nebraska Department of Revenue 2018).



When compared to Lancaster County communities, Firth is the only community that has seen a decrease in the amount of taxable sales from 2010 to 2018.

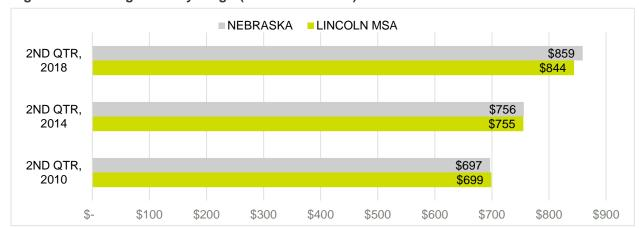


Figure 2.8. Average Weekly Wage (FIVE RULE 2019).

Wages within the Lincoln MSA have kept pace with the growth in wages across Nebraska. All workers in Nebraska saw a slightly larger increase in wages from 2014.

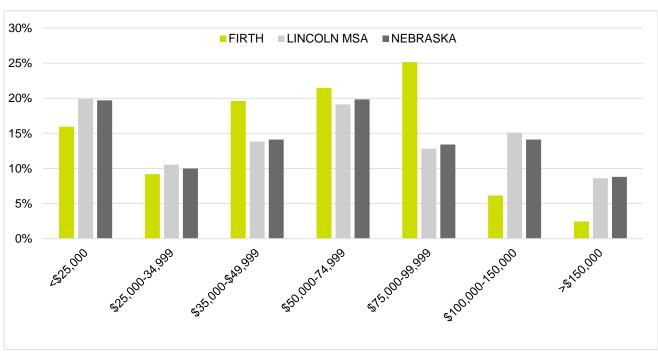


Figure 2.9. Household Incomes, Firth, Lincoln, Metropolitan Statistical Area, and Nebraska (ACS 2017).

Incomes in Firth are strong, and 25 percent of the households have an annual income of \$75,000 – \$99,000. Firth, the Lincoln MSA, and Nebraska all have a third of households earning more than \$75,000 per year, yet each also has more than 10 percent of households earning an annual income of less than \$20,000, suggesting that a wide range of appropriately priced homes need to be available to accommodate the entire population.

2.3 Population and Economic Projections-Key Takeaways

Potential for Residential Growth

The potential for residential growth for the Village of Firth is strong. The Lincoln area is growing as a whole, and the opportunity to increase the number of homes and residents is present without the village making any additional attempts to recruit people to the area.

Type of Residential Growth

The community will need to remain conscientious of the type of residential growth that comes to Firth, particularly north of Firth Road. The challenge for the community's leadership and residents will be to ensure that the village retains its sense of community on both sides of Firth Road.

Economic Growth

The local economy in Firth is not as strong as the residential growth potential. In order to ensure that Firth remains a community, the village will have to support local businesses and be thoughtful about reserving land and developing it in a manner that attracts commercial businesses offering needed services for local residents.

3.0 TRANSPORTATION ROUTES AND FACILITIES

NRS § 19-903

The general location, character, and extent of existing and proposed major roads, streets, and highways, and air and other **transportation routes and facilities**.

3.1 Routes

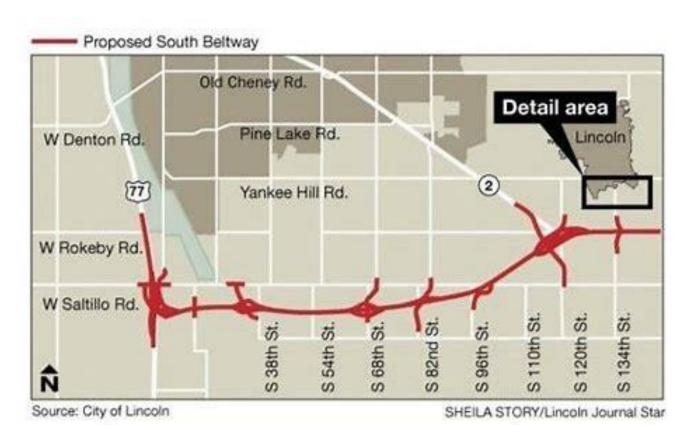
The Village of Firth has two local forms of transportation facilities: streets and sidewalks. The village is also affected by the active rail line on the east side of the village and by U.S. Highway 77, located about 5 miles east of the village. Firth Road is an arterial road that brings vehicle traffic in and out of the village. The main collector within Firth is 82nd Street, which brings vehicle traffic to the village and Firth Road. Everett and Nemaha streets with the village also function as collectors.

The location of Norris school north of Firth and the majority of commuters driving to work in Lincoln increases the use and decreases the safety of the county roads north of Firth, especially on Firth Road, South 68th Street, and South 82nd Street. In the summer of 2018, Lancaster County performed a traffic study was performed for South 68th Street (see Appendix A), which is the primary route to Norris schools. Norris schools serve several communities located south of Lincoln, including Firth students. The study concluded that portions of South 68th Street would warrant necessary improvements to enable this collector to accommodate increasing vehicle traffic.

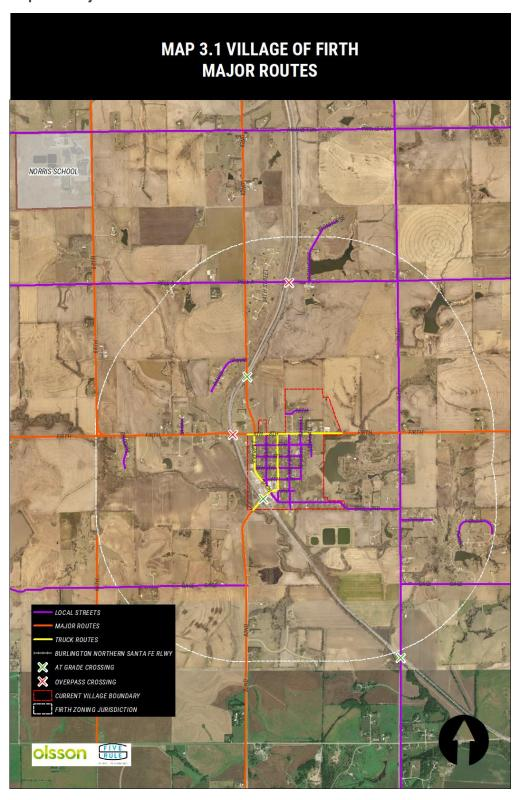
Firth Road is owned and maintained by the village within the village's corporate limits, and it is owned and maintained by the county outside of the corporate limits. The village should carefully consider additional driveways and access off Firth Road in the future to maximize traffic flow on this arterial roadway.

The Lincoln South Beltway is a new route that will connect Highway 77 and Highway 2, south of Lincoln. The beltway is scheduled to be open to travelers by 2022 and is predicted to increase the amount of traffic and economic activity south of Lincoln, which will most likely affect Firth as well. Increasing traffic in the southern Lancaster County will require that the village pay special attention to approving new developments with additional through routes.

Figure 3.1. Lincoln South Beltway.



Map 3.1. Major and Local Routes.



3.2 Local Facilities

Figure 3.2 outlines responses found in the community survey. When asked about their satisfaction with local transportation routes in and around Firth, over one-third of respondents rated the sidewalk system as inadequate or highly inadequate. Almost one-third of respondents were also dissatisfied with the hike/bike trail in/around Firth. These responses indicate that residents would rather see improvement in walking/biking transportation facilities instead of local streets and roads.

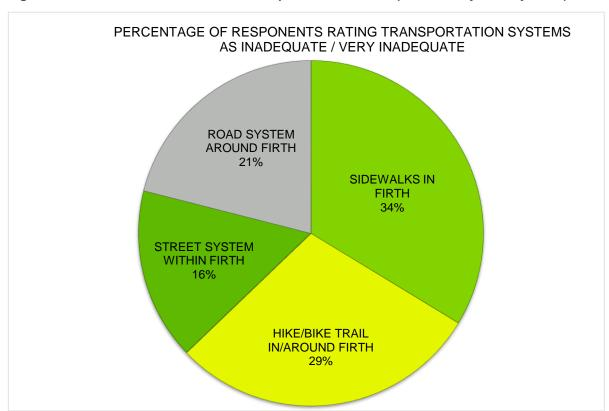
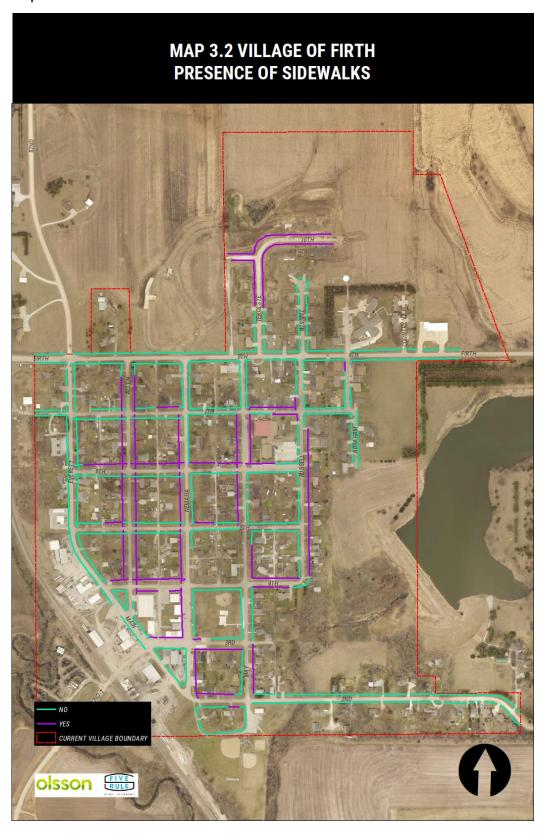


Figure 3.2. Satisfaction with Local Transportation Routes (Community Survey 2018).

Map 3.2 represents the current location of sidewalks in Firth. The access to local sidewalks for residents on the north side of Firth Road will be continually changing as Northridge Addition continues to develop. The sporadic sidewalk system on the south side of Firth Road will stay the same unless the village takes steps to redevelop certain blocks and require the installation or repair of sidewalks during the building permit approval process. The village could choose to identify certain streets where off-street parking could be restricted to one side in order to make room for a shared pedestrian/bike lane. Road sharing may prove to be a more realistic option that serves bicyclists/pedestrians rather than requiring the installation/repair of the current sidewalk system. The newest residential addition the village approved was installed with a sidewalk network because the Village of Firth now requires sidewalks in all its new additions.

Map 3.2. Presences of Sidewalks.



The village recently began a trail master plan that has been delayed because of uncertainty concerning right-of-way and the overall vision for the future development of Firth.

Upon completion of this comprehensive plan, the village could return to the trail master plan and consider ways to share the road system, especially within neighborhoods on the south side of Firth Road.

3.3 Future Roadway Plan

The roadway plan is based upon the proposed future uses that will consist primarily of residential with some commercial lots reserved for services that will accommodate the anticipated residential growth.

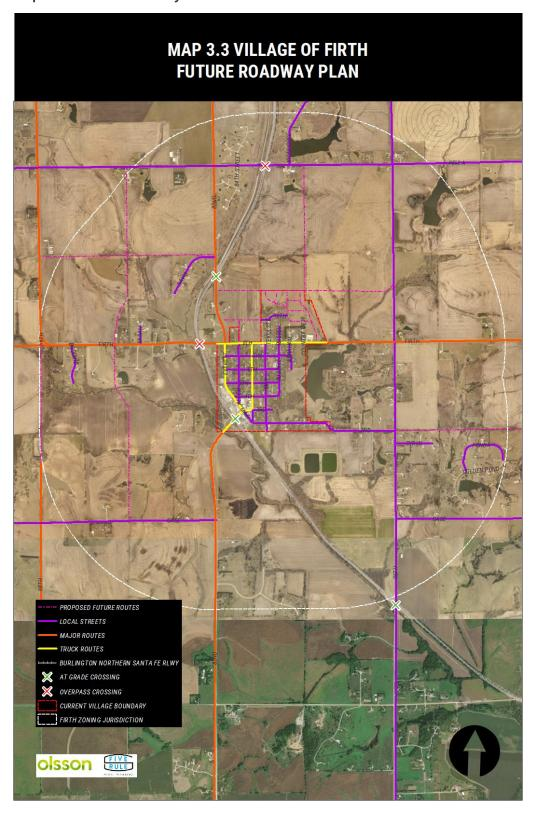
As neighborhoods are planned, Firth will thoughtfully consider the need for through streets and multiple routes. The village needs to consider how to best utilize existing rail crossings, within the Village and the 1-mile extraterritorial zoning jurisdiction (ETJ). Currently, two overpass and three at-grade crossings are present, new roadway should be planned to utilize these existing structures.

This road plan has one primary goal: Increase the number of through east-west and north-south routes without adding or subtracting any current railroad crossings.

Careful transportation planning will be needed to avoid unsafe and inefficient situations that cause underdeveloped rural roads to serve increasing levels of daily vehicle traffic.

Map 3.3 represents proposed vehicle routes that should be considered should Firth continue to develop. Future collector streets are critical to facilitating traffic movements for future developments. The dedication of future right-of-way during the preliminary platting process will ensure collector streets will be developed with future development.

Map 3.3. Future Roadway Plan.



3.4 Transportation-Key Takeaways

Sidewalks and Trails

The community survey results indicated that the public is least satisfied with the adequacy of routes for pedestrians (walking) and trails (biking/hiking). The sidewalk system in Firth is sporadic and inconsistent, yet the roads, especially those in Original Town Firth (south of Firth Road) are wide and serve low levels of daily vehicle traffic. Therefore, the village should consider using road-sharing techniques along with sidewalk repair / installation options.

Trail Master Plan

The village has a trail master plan underway. Its completion has been delayed based upon the large number of unanswered questions concerning the need for right-of-way and the uncertainty of how Firth will continue to develop. The adoption of the comprehensive plan should inform the trail master plan, thereby assisting with its completion. As new neighborhoods are built and original neighborhoods are maintained, the village will consider routes where sidewalks and trails can serve a dual purpose.

Road System

Especially on the north side of Firth Road, several routes have been proposed that will become local streets (carrying people directly to their destinations) and collectors (delivering people to/from Firth). As the Northridge Addition is built out and additional subdivisions are considered, the village must pay special attention to ensuring the creation of through streets and multiple routes to serve travels to, from, and within Firth.

As South Lincoln continues to develop, Hickman continues to grow, and new residents place their children in the Norris School District, the village will need to consistently plan and advocate for multiple north-south vehicle routes and adequately developed roads.

4.0 PRESENT AND PROJECTED COMMUNITY FACILITIES

NRS § 19-903:

The general location, type, capacity, and area served of <u>present and projected or</u> <u>needed community facilities</u> including recreation facilities, schools, libraries, other public buildings, and public utilities and services.

4.1 Public Input

When taking the community survey, residents were asked to rate their level of satisfaction with community facilities and services.

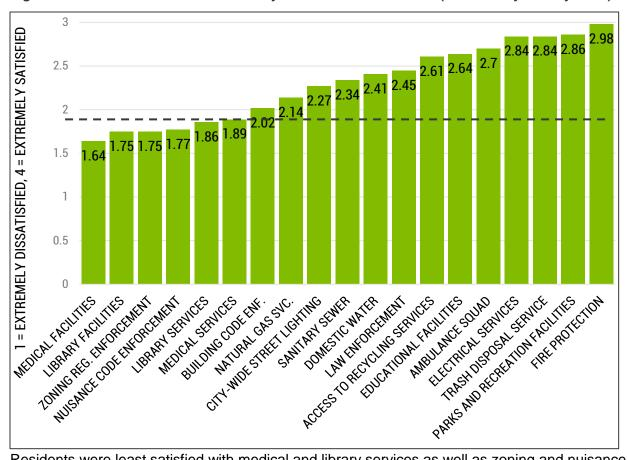


Figure 4.1. Satisfaction with Community Facilities and Services (Community Survey 2018).

Residents were least satisfied with medical and library services as well as zoning and nuisance code enforcement. Most respondents also felt that parks and recreational facilities and services and fire protection provided the most adequate facilities/services to residents.

4.2 Public Lands and Buildings

Map 4.1 shows the location of public lands and buildings. The village owns/has ownership interests in several properties and structures, including the following:

- 2 Parks: Main Park and Ballfields
- 1 Maintenance Building
- 1 Multipurpose Building: Village Office / Community Building
- 1 Rural Fire District Building (shared with communities served by the Firth Rural Fire District)
- 2 Wellhouses
- 1 Water Tower Site
- 1 Lagoons Field

10 Public lands, facilities, and buildings

Though it is not within the ownership of the village, nor is it yet an official park, land has been identified for future park space on the north side of Firth Road, located within what will be Phase III, Northridge Addition.

Map 4.1. Publicly Owned Lands and Buildings.



4.3 Water and Wastewater Facilities

The Village of Firth operates its own water and wastewater system. The village has several 4-inch domestic water mains that would be considered be undersized today. Recommended Standards for Water Works recommends that, in order to provide adequate fire protection, a water main must be no less than 6 inches in diameter.



The village currently maintains three wells. Only one of those is currently used; the other two are intended for future use. The largest and newest well is located near the water tower, the second well is located on the same lot as Main Park, and a third well is located near the ballfields. The third well has nitrate issues and will most

likely be abandoned. The Nebraska Legislature

authorizes public agencies to create a wellhead protection plan, which identifies public wells and provides means for protecting the land surrounding those wells. The village has an adopted wellhead protection plan.



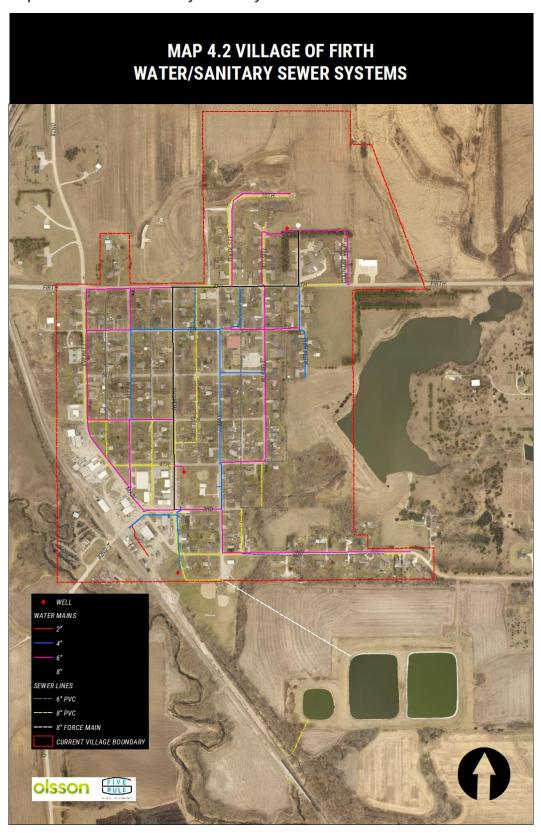
Table 4.1. Village of Firth Water Consumption (Village of Firth 2018).

| | GALLONS CONSUMED | REVENUE GENERATED |
|------------|------------------|-------------------|
| 2014 | 13,757,000 | \$90,533.00 |
| 2018 | 15,506,000 | \$121,308.00 |
| % INCREASE | 13 | 34 |

In 2014, the village supplied 13,757,000 gallons of fresh water to residential, commercial, and industrial customers and generated a revenue of \$90,533. Four years later, in 2018, consumption grew by over 1.5 million gallons, and 15,506,000 gallons were supplied to customers, which generated \$121,308 in revenue.

In 2016-2017, the village completed a lift station and lagoon overhaul. Although there are no official plans to transition from a lagoon system to a wastewater treatment plant, the village anticipates the eventual transition from a lagoon system to a full treatment plant because of expected residential growth and because of state regulations.

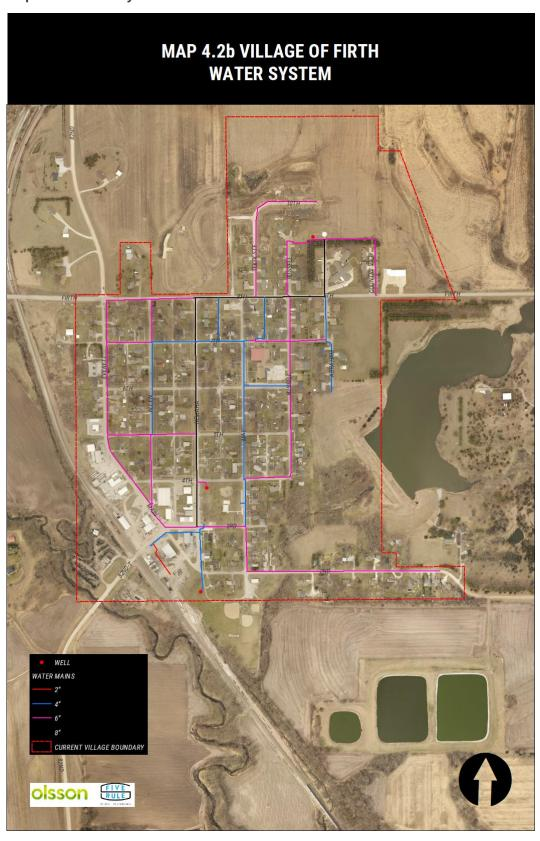
Map 4.2. Water and Sanitary Sewer Systems.



Map 4.2.a Sanitary Sewer System.



Map 4.2.b Water System.



4.4 Parks

The village currently owns and maintains two parks: Main Park and Ballfields.

Main Park

Main Park is roughly 2.07 acres. The park encompasses and entire block and serves local and nearby residents with a splashpad, playground equipment, a basketball court/tennis court, two picnic shelters, and open space.

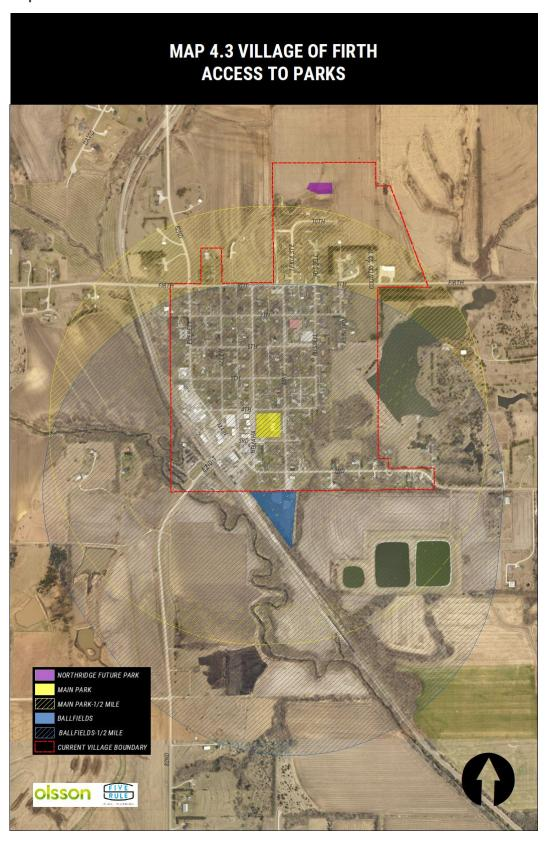
Ballfields

Ballfields Park is 12.05 acres and provides playground equipment, two softball/baseball fields, and one volleyball court.

The total size of park space offered by both parks is 14.12 acres. Standards provided by the American Planning Association state that 2 acres of parkland should be dedicated for every 100 residents in a community. Based upon Firth's most current population estimate of 621 (ACS 2016), the village should have 12.42 acres of park space. Currently, the village has adequate park space. However, the anticipated residential growth north of Firth Road will require additional park space. When the Firth population reaches 700 residents, the village will be heading into a park space shortage.

Map 4.3 shows the two locations of Firth's two current parks and the proposed location of park space in the Northridge Addition as well as a one-half mile radius around each park. Based on the one-half mile radius, most residents live within one-half-mile of a current park. However, many new residents on the north side of Firth Road are currently outside of the radius. Furthermore, these residents are forced to cross Firth Road, a busy collector street, when attempting to visit either park. Being forced to cross Firth Road to visit a park is most likely having three negative effects on residents: (1) feeling of decreased safety; (2) decreased likelihood to walk and visit either park; and (3) decreased likelihood of identifying themselves as members of the Firth community.

Map 4.3. Access to Parks.



4.5 Community Facilities – Key Takeaways

Community Facilities and Services

According to the community survey, residents are least satisfied with access to library services and medical services. As population grows, the village could investigate the cost and feasibility of introducing and increasing local library services. The village can also reserve space and investigate the feasibility of recruiting medical professionals and services to the community. The access to several medical facilities in several nearby towns will make the attraction of medical services a challenge. The village should be prepared to offer incentives to assist healthcare providers in establishing a practice.

Emergency Services

Residents voiced the greatest level of satisfaction with emergency services and parks/recreation. The Firth Rural Fire District has a new facility; however, growing population should equate to a growing base of volunteer firefighters. To date, this has not been the case, and the Rural Fire District is challenged with recruiting a capable volunteer force. Furthermore, the increasing traffic on Lancaster County roads has increased the occurrence of accidents with injuries, thereby placing greater strain on the Firth Rural Fire District. As residents continue to call Firth home, and as the Norris School District continues to expand, having adequate emergency services will be an ongoing concern. Firth is only one of the villages served by the rural fire district, yet the ability of the district to manage its workload will affect the quality of life and safety of residents.

The village has an agreement with the Lancaster County Sheriff's Department to provide local law enforcement to services to Firth residents. Increasing amounts of traffic moving through the Firth community at increasingly faster speeds is a growing concern for the community. The village has control of Firth Road within its corporate limits and has purchased and used a radar sign intended to slow traffic along Firth Road; however, traffic enforcement is within the sector of responsibility for the Sheriff's Department.

Wastewater Facilities

As part of capital improvement planning, the village will need to remain prepared to invest in the maintenance and expansion of its current system and eventual wastewater treatment plant.

Park and Recreation

During all three phases of the public input process, residents continually pointed to the parks facilities as one of the most important quality-of-life attractions that brought people to Firth. However, residents, especially those on the north side of Firth Road, voiced concerns about the difficulties involved with crossing Firth Road to visit the parks. The village currently has enough park space to serve its residents; however, new residents on the north side are more than one-half mile away from a park, and Firth Road is a barrier. Therefore, future park space has been identified and reserved for the expansion of the park system in Firth.

Upon the completion of this comprehensive plan and approval of Map 5.4 the village should complete its master trails plan, since residents also voiced a strong desire for a trails system.



5.0 LAND USE AND ANNEXATION

NRS § 19-903:

The proposed general distributions, general location, and extent of the uses of land for agriculture, housing, commerce, industry, recreation, education, public buildings and lands, and other categories of public and private use of land;

5.1 Existing Land Use

In order to determine future land use goals for Firth, goals for Firth, the planning team completed an inventory of the village's current land situation in the fall of 2018.

Table 5.1. Existing Land Use by Number of Lots (FIVE RULE 2019).

| USE | # OF LOTS | % OF TOTAL LOTS |
|---------------------------|-----------|-----------------|
| AGRICULTURE | 58 | 11 |
| CIVIC/RELIGIOUS | 3 | 1 |
| COMMERCIAL | 21 | 4 |
| QUASI-PUBLIC | 12 | 2 |
| INDUSTRIAL | 19 | 4 |
| OPEN/NON-DEVELOPABLE | 5 | 1 |
| RESIDENTIAL-MULTI-FAMILY | 15 | 3 |
| RESIDENTIAL-SINGLE FAMILY | 335 | 66 |
| VACANT BUILDINGS | 3 | 1 |
| VACANT LOTS | 38 | 7 |
| TOTAL | 509 | 100 |

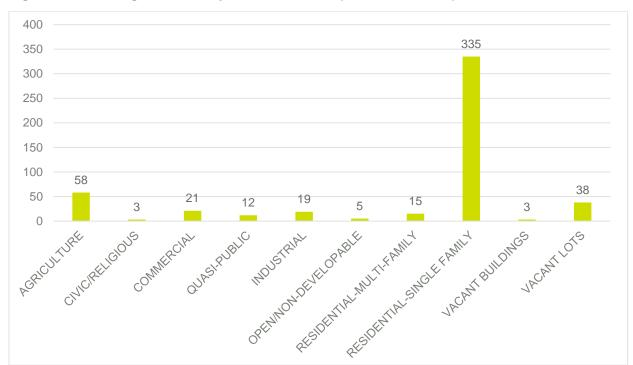


Figure 5.1. Existing Land Use by Number of Lots (FIVE RULE 2019).

Table 5.2. Existing Land Use by Number of Acres (FIVE RULE 2019).

| USE | # OF ACRES | % OF TOTAL ACRES |
|---------------------------|------------|------------------|
| AGRICULTURE | 2760 | 74 |
| CIVIC/RELIGIOUS | 12 | 0 |
| COMMERCIAL | 13 | 0 |
| QUASI-PUBLIC | 54 | 1 |
| INDUSTRIAL | 35 | 1 |
| OPEN/NON-DEVELOPABLE | 32 | 1 |
| RESIDENTIAL-MULTI-FAMILY | 3 | 0 |
| RESIDENTIAL-SINGLE FAMILY | 751 | 20 |
| VACANT BUILDINGS | 1 | 0 |
| VACANT LOTS | 68 | 2 |
| TOTAL | 3728 | 100 |

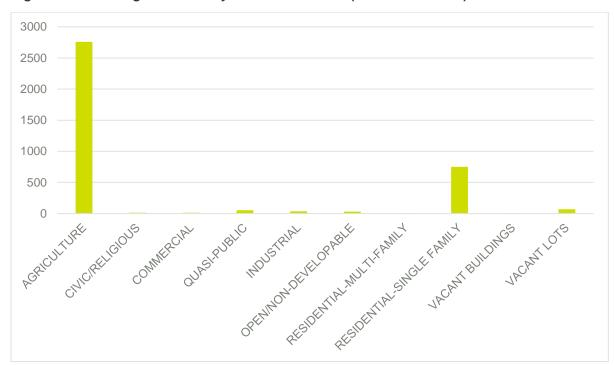
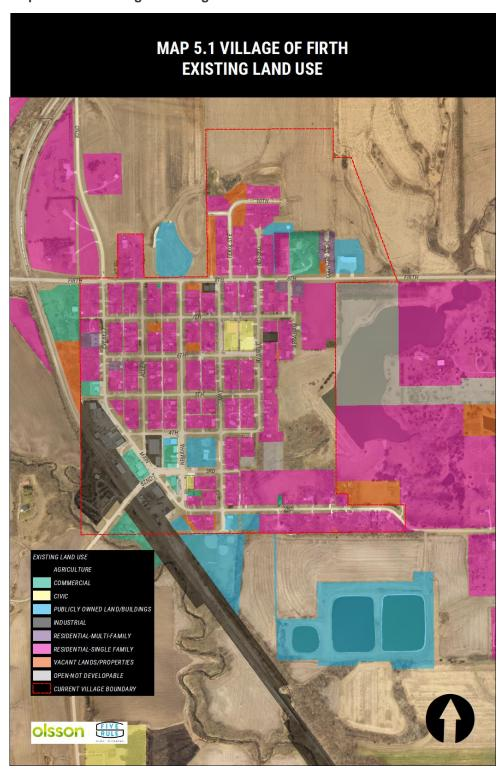


Figure 5.2. Existing Land Use by Number of Acres (FIVE RULE 2019).

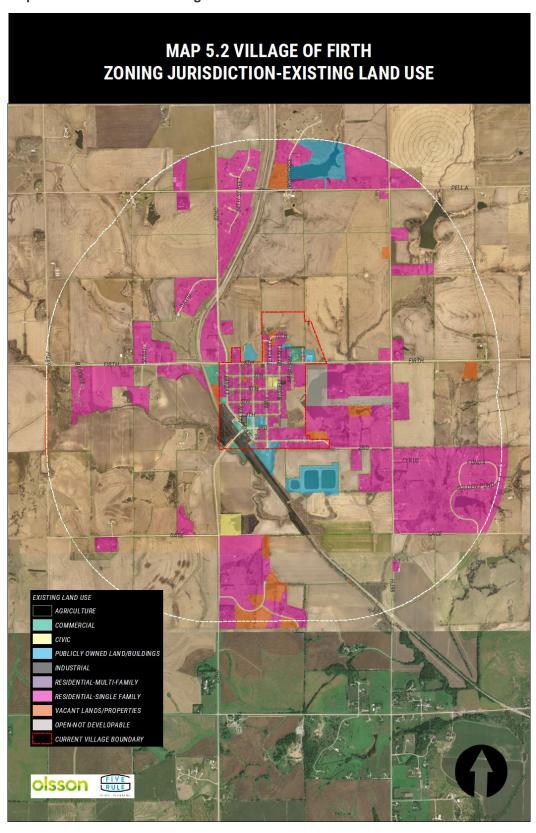
When considering land use by lots, the primary users of land are categorized as residential, vacant lots, and commercial. When considering the number of acres occupied by a certain use, residential, agricultural, and industrial are within the top three users of land.

Map 5.1. Firth Village Existing Land Use.



An inventory of the land uses within the 1-mile ETJ was also completed. The land within the ETJ is mainly occupied by agricultural and residential lots.

Map 5.2. Firth 1-Mile Existing Land Use.



5.2 Condition and Status of Structures

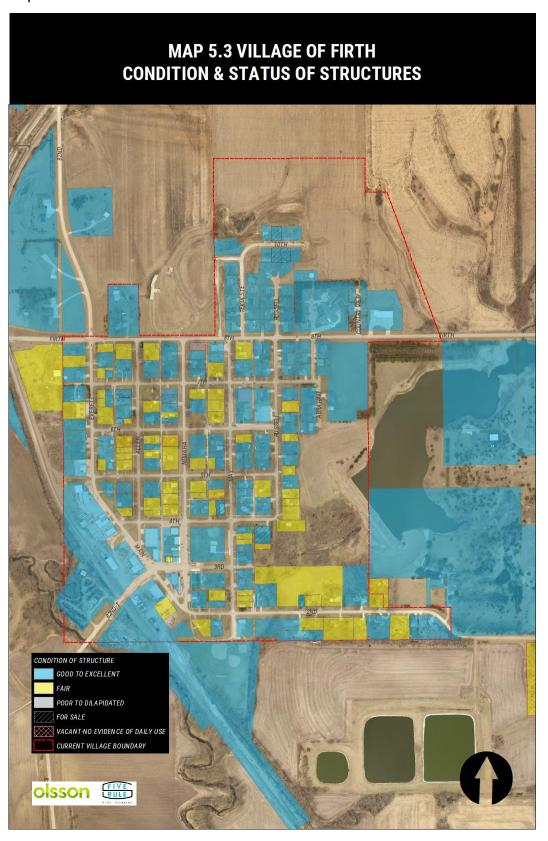
Firth is a well-maintained community, and most of the structures are labeled as good to excellent. While the vacancy status of some lots was questioned, very few lots had structures in a poor or dilapidated condition, and no abandoned structures were identified.



Figure 5.3. Satisfaction with Community Appearance (Community Survey 2018).

According to the data shown in Figure 5.3, respondents are satisfied with most aspects of Firth. The categories that received the lowest marks from residents were vacant lots, vacant houses, and the Firth Business District.

Map 5.3. Condition and Status of Structures.



5.3 Public Input

Survey questions that affected the village's future land use goals are displayed below. Business diversity was the most important value to survey respondents, followed by tourism and accessibility.

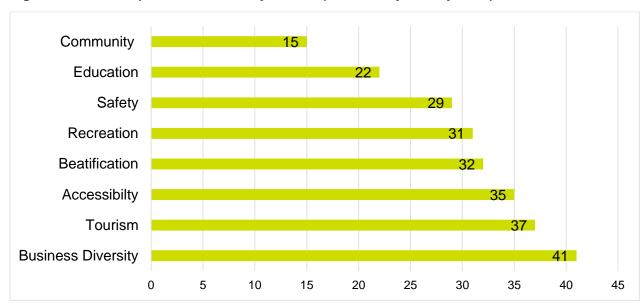


Figure 5.4. Most Important Community Values (Community Survey 2018).

Community - Knowing neighbors, friendliness, and awareness of people and activity

Education – High-quality public-school options for K-12 students

Safety – Reducing potential hazards and low crime rate

Recreation - Spaces and programs to encourage activities for citizens and visitors

Beatification – Improving the exterior appearance of buildings, sidewalks, and public spaces

Accessibility – Location and proximity to resources while staying in a rural setting

Tourism – Make visitors aware of and want to visit Firth

Business Diversity - Various and additional business to increase activity

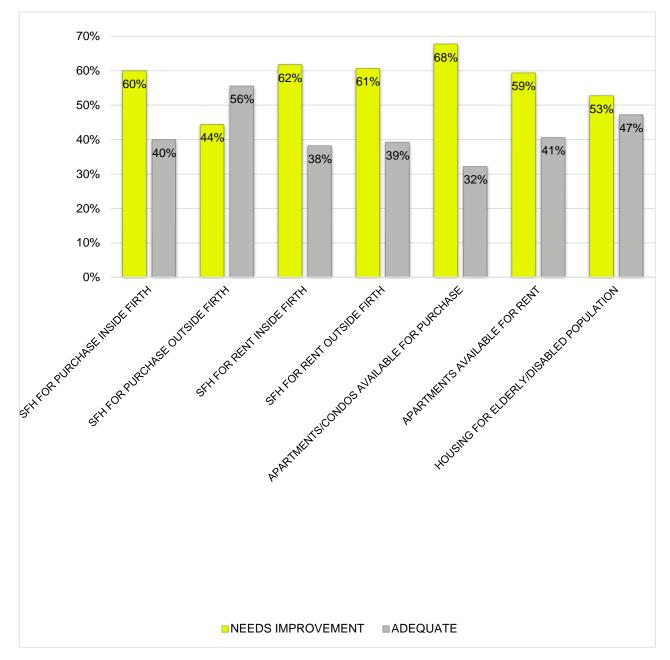


Figure 5.5. Housing Options (Community Survey 2018).

At least 60 percent of respondents felt that housing choices inside Firth needed improvement; those housing types in need of improvement ranged from single-family homes (SFH) for purchase, apartments for rent, and SFH for rent.

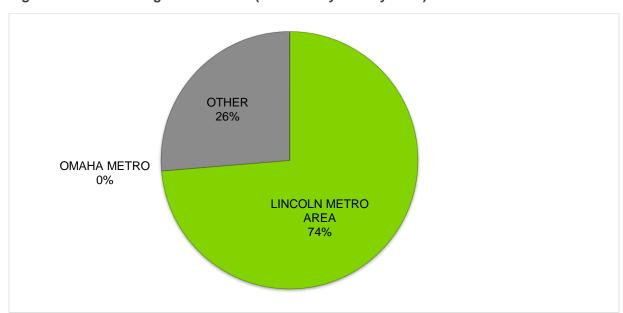


Figure 5.6. Commuting Destinations (Community Survey 2018).

When asked what quality-of-life factors were the most important, respondents ranked safety, health, business opportunities, relationships, and food security as the top five most valuable. Respondents were then asked to rank their current level of satisfaction with the same quality of life aspects in Firth, they rated business opportunities, food security, and health in the bottom five. The full written survey is included In Appendix B of this plan. Each quality-of-life aspect was defined within the survey question.

Figure 5.7. Quality of Life (Community Survey 2018).

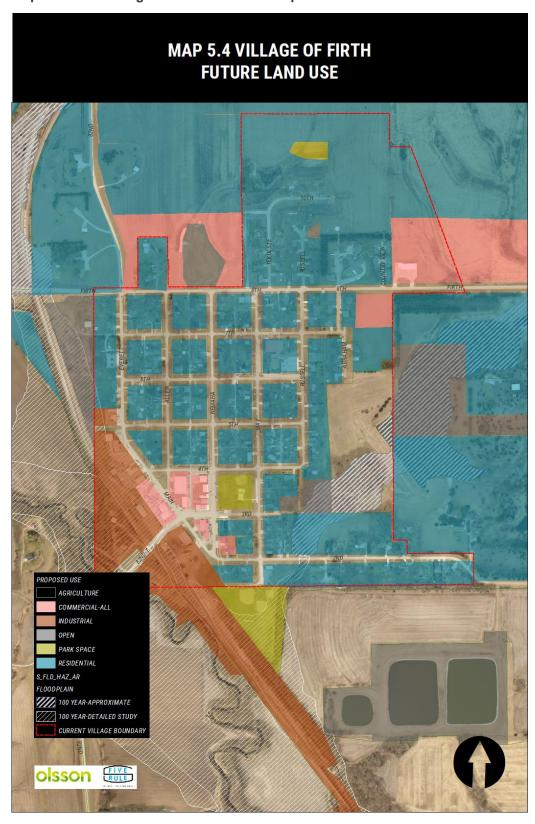
| QUALITY-OF-LIFE FACTORS COMPARISON (MOST IMPORTANT TO LEAST IMPORTANT) | | | |
|---|--------------------------------|--|--|
| MOST IMPORTANT PERSONALLY | LEVEL OF SATISFACTION IN FIRTH | | |
| SAFETY | RELIGION | | |
| HEALTH | SAFETY | | |
| BUSINESS OPPORTUNITIES | RELATIONSHIPS | | |
| RELATIONSHIPS | EDUCATION | | |
| FOOD SECURITY | COMMUNITY | | |
| COMMUNITY | BUSINESS OPPORTUNITIES | | |
| WEALTH WEALTH | | | |
| RELIGION | FOOD SECURITY | | |
| EDUCATION HEALTH | | | |

5.4 Future Land Use Map

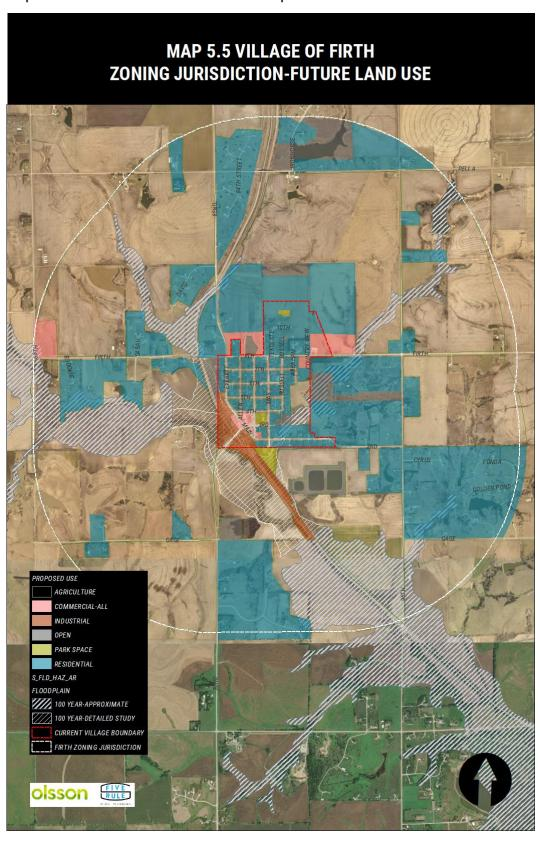
Based upon the existing land use inventory, projected residential growth, and the input provided by current residents, a proposed future land use (FLU) map was drafted. The proposed FLU map was presented to the public during an all-day open house event held at the Firth Community Center on April 9, 2019. Members of the public viewed the proposed FLU map and were invited to ask questions and provide feedback.

Input provided from the general public during the day was reviewed and discussed at a joint meeting between the Firth Planning Commission and the village board. At the end of that that joint session, the planning commission voted to recommend the proposed FLU map and the board subsequently voted to approve the proposed FLU map. That approved version of the FLU map (including the ETJ) is provided on the following pages.

Map 5.4. Firth Village Future Land Use Map.



Map 5.5. Firth 1-Mile Future Land Use Map.



5.5 Future Land Uses – Subuses

The FLU map is divided into primary categories. Acceptable subuses for each category is listed below.

Agriculture

Village of Firth (Utility, Storage, Landfill, Recycling)

Industrial

Village of Firth Utilities (Utility, Storage, Landfill, Recycling)

Commercial

Civic Uses (Religious, Educational)
Village of Firth (Office, Library, Community Center)

Residential

Civic Uses (Religious, Educational)
Village of Firth (Office, Library, Community Center, Park Space)

5.6 Rationale Behind the Proposed FLU Map

Increased Commercial Spaces

The proposed FLU map intends to attract small-scale commercial services that will complement Firth's downtown business district while also meeting the daily needs of residents living in Firth. Survey respondents and interview participants both made similar requests for increased access to service providers such as medical and retail establishments that carry daily grocery and household items. In addition to ensuring that downtown space remains open to commercial businesses, some spots along Firth Road have also been identified that can serve the daily traffic headed to Norris schools or work in Lincoln.

Adjacent Residential Development

The anticipated growth and desire for additional housing options has been consistently communicated throughout the planning process. The type of residential development desired is varied, from large-lot, high-end single-family homes; to small-lot workforce, owner-occupied housing; to small homes, town homes, and apartments for rent. In order to ensure that the Village of Firth can grow and offer a variety of housing choices, all future residential development within the ETJ should take place adjacent to the village and be annexed and served by village facilities. The existing neighborhoods south of Firth Road should continue to be maintained as residential neighborhoods primarily occupied by single-family homes. The residential growth north of Firth Road should include a variety of lot sizes and housing types.

5.7 Amendments to the Future Land Use Map

Should a compelling case be made to change a proposed future use, the Firth Village Board of Trustees may consider and approve amendments to this plan only after receiving a written report from the planning commission and holding a public hearing.

The planning commission will also hold a public hearing before submitting a written report to the village board (NRS 19-901).

5.8 Annexation

"The Village of Firth Board of Trustees may choose to include within the corporate limits any adjacent lands that are urban or suburban in character," (NRS 17-405).

The village chairperson and board of trustees will only add adjacent lands as defined by, NRS 17-405.02: "lands, lots, tracts, streets, or highways shall be deemed contiguous although a stream, roadway, embankment, strip, or parcel of land not more than five hundred feet wide lies between such lands, lots, tracts, streets, or highways and the corporate limits of a village."

"The village chairperson and board of trustees will only add adjacent lands after ensuring that, within one year from the time of addition, those inhabitants of the adjacent lands are able to receive the same benefits and be subject to the same regulations as those inhabitants within the village," (NRS 17-405.04).

In accordance with benefits and regulations are defined as, "police, fire, snow removal, and water service... such inhabitants shall be subject to the ordinances and regulations of such city or village" (NRS 17-405.04).

REFERENCE LIST

- 1. ASC 2017 (American Community Survey), United States Census Bureau Data
- 2. Community Survey 2018, conducted as part of the Firth Housing Market Study and Comprehensive Plan in 2018 by Center for Entrepreneurship and Rural Development, University Nebraska Kearney.
- 3. Nebraska Department of Revenue 2018

APPENDIX A

South 68th Street Operations and Safety Study

08/30/18





Speed Study

A speed study was completed at five locations and the results are shown in Table 1.

Table I. 85th Percentile & Median Speed

| | | 85th Percentile Speed (mph) | | Median Speed (mph) | |
|----------------|------------------|-----------------------------|-------|--------------------|-------|
| Roadway | Location | NB | SB | NB | SB |
| S. 68th Street | North #I | 66.95 | 65.65 | 58.39 | 48.93 |
| S. 68th Street | North Central #2 | 59.09 | 59.50 | 53.91 | 56.00 |
| S. 68th Street | Central #3 | 54.60 | 66.90 | 52.00 | 54.55 |
| S. 68th Street | South Central #4 | 69.72 | 66.16 | 55.18 | 48.68 |
| S. 68th Street | South #5 | 62.01 | 61.60 | 59.37 | 54.14 |
| Direction | onal Average | 62.47 | 63.91 | 55.77 | 52.46 |
| Overall Ro | oadway Average | 63.19 | | 53 | .92 |

The Operations Problem...

Currently, ADT's on S. 68th Street range from 6,600 in the north to 6,175 in the south. In 2040, it is estimated the ADT's will grow and range from 11,360 in the north to 10,630 in the south. Existing and future ADT volumes for the corridor are shown in **Table 2**. The LOS C threshold, per the Lincoln - Lancaster County Planning Department, for a 2-lane surfaced street without turn lanes is of 6,000 ADT. Will turn lanes added the capacity jumps to 14,000 ADT.

Table 2. Roadway Capacity

| Roadw | vay Segment | Facility Type | Threshold ADT (LOS C) | 2018 Existing ADT | 2040 Future ADT |
|---------------------|-------------------|--|-----------------------------|----------------------|-----------------------|
| | Saltillo Road – | 2-lane surfaced street, without turn lanes | 6,000 | 6,600 | 11,360 |
| S. 68 th | Roca Road | 2-lane surfaced street, with turn lanes | 14,000 | 6,600 | 11,360 |
| Street | Roca Road – Firth | 2-lane surfaced street, without turn lanes | 6,000 | 6,175 | 10,630 |
| | Road | 2-lane surfaced street, with turn lanes | 14,000 | 6,175 | 10,630 |

An auxiliary turn lane analysis was completed for the major study area intersections and the results are shown in **Table 3**.

08/30/18





Table 3. Auxiliary Turn Lane Analysis Summary

| able 3. Auxiliary Turn Lane Analysis Summary | | | | | | |
|--|--------------------|----------------------|----------------------|----------------------|----------------------|--|
| Intersection | Warrant | 2018 Existing | | 2040 Future | | |
| miter section | vvai raiic | AM Peak | PM Peak | AM Peak | PM Peak | |
| Saltillo Road | EB Right-Turn Lane | Existing RT Lane | Existing RT Lane | Existing RT Lane | Existing RT Lane | |
| & S. 68 th Street | NB Approach | Existing Two Lane | Existing Two Lane | Existing Two Lane | Existing Two Lane | |
| 3. 66 Street | WB Left-Turn Lane | Existing LT Lane | Existing LT Lane | Existing LT Lane | Existing LT Lane | |
| | NB Left-Turn Lane | Existing LT Lane | Existing LT Lane | Existing LT Lane | Existing LT Lane | |
| | NB Right-Turn Lane | NO | NO | YES | YES | |
| S. 68 th Street & | EB Approach | Existing Two Lane | Existing Two Lane | Existing Two Lane | Existing Two Lane | |
| Roca Road | SB Left-Turn Lane | Existing LT Lane | Existing LT Lane | Existing LT Lane | Existing LT Lane | |
| | SB Right-Turn Lane | NO | NO | NO | NO | |
| | WB Approach | Existing Two Lane | Existing Two Lane | Existing Two Lane | Existing Two Lane | |
| | NB Left-Turn Lane | Existing LT Lane | Existing LT Lane | Existing LT Lane | Existing LT Lane | |
| | NB Right-Turn Lane | NO | YES | YES | YES | |
| S. 68 th Street & | EB Approach | Existing Two Lane | Existing Two Lane | Existing Two Lane | Existing Two Lane | |
| Panama Road | SB Left-Turn Lane | Existing LT Lane | Existing LT Lane | Existing LT Lane | Existing LT Lane | |
| | SB Right-Turn Lane | NO | NO | NO | NO | |
| | WB Approach | Existing Two Lane | Existing Two Lane | Existing Two Lane | Existing Two Lane | |
| | NB Left-Turn Lane | NO | NO | YES | YES | |
| | NB Right-Turn Lane | NO | NO | NO | NO | |
| S. 68 th Street | EB Approach | One Lane | One Lane | One Lane | One Lane | |
| & Princeton Road | SB Left-Turn Lane | NO | NO | NO | NO | |
| | SB Right-Turn Lane | YES | NO | YES | YES | |
| | WB Approach | One Lane | One Lane | One Lane | One Lane | |
| S. 68 th Street | NB Left-Turn Lane | Existing LT Lane | Existing LT Lane | Existing LT Lane | Existing LT Lane | |
| & Norris High | EB Approach | One Lane | One Lane | Two Lanes | Two Lanes | |
| School | SB Right-Turn Lane | Existing RT Lane | Existing RT Lane | Existing RT Lane | Existing RT Lane | |
| C. 40th C | EB Left-Turn Lane | NO | NO | NO | NO | |
| S. 68th Street | | Existing RT | Existing RT | Existing RT | Existing RT | |
| & Firth Road | WB Right-Turn Lane | Lane | Lane | Lane | Lane | |

08/30/18





MUTCD traffic signal warrant analysis was completed for the major study area intersections and the results are shown in **Table 4**.

Table 4. Traffic Control Device Warrant Summary

| able 4. Trailic Control Device Warrant Summary | | | | |
|--|-----------|----------------------|----------------------|--|
| Intersection | MUTCD | Is Warra | ant Met? | |
| intersection | Warrant | 2018 Existing | 2040 Future | |
| C (Odb 0 Caldilla Dan d | Warrant I | YES | YES | |
| S. 68th & Saltillo Road | Warrant 2 | YES | YES | |
| C (0.1 C 0 D | Warrant I | NO | YES | |
| S. 68th Street & Roca Road | Warrant 2 | NO | YES | |
| C (Od Comma Domina | Warrant I | NO | NO (0% WB rights) | |
| S. 68th Street & Panama Road | Warrant 2 | NO | NO (0% WB rights) | |
| C (0) C | Warrant I | NO | YES | |
| S. 68th Street & Princeton Road | Warrant 2 | NO | YES | |
| S. 68th Street & Norris High | Warrant I | NO | YES | |
| School | Warrant 2 | NO | YES | |
| C (Oth Carret O First D | Warrant I | NO (0% WB rights) | NO (0% WB rights) | |
| S. 68th Street & Firth Road | Warrant 2 | NO (0% WB rights) | NO (0% WB rights) | |

08/30/18





The Safety Problem...

The crash history for the period of I/I/2013 to 2/28/2018 was examined between Firth Road and Saltillo Road (including intersections) to locate crash patterns and identify crash causality. Over the 5-year 2-month analysis period 61 crashes occurred in segments along with another 50 at the intersections for a total of III accidents. **Figure A** and **Figure B** display the crash rates for roadway segments and intersections along S. 68th Street comparted to the Nebraska statewide average crash rates.

Figure A. S. 68th Street Segment Crash Rate Summary

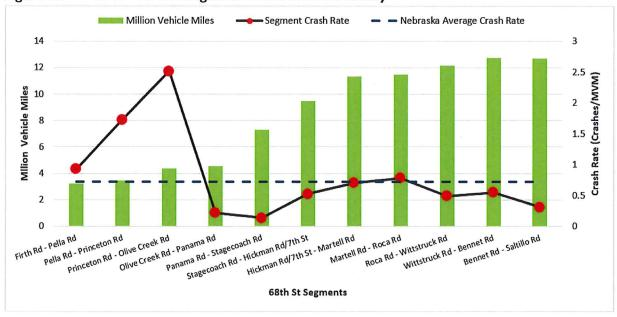
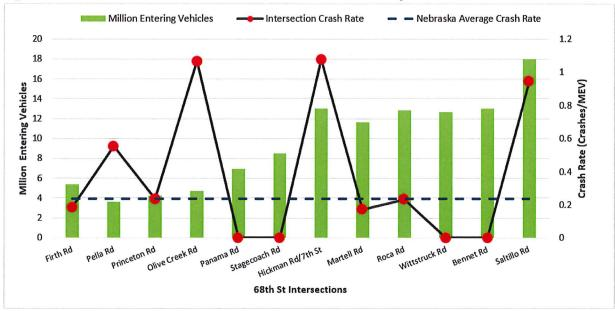


Figure B. S. 68th Street Intersection Crash Rate Summary



08/30/18





Safety Countermeasures

Countermeasure 1: Saltillo Road Intersection Warning System

The cost for Countermeasure I was estimated at \$100,000 in 2018 dollars with a projected life of 10 years. **Table 5** summarizes the benefit-cost calculations for the Countermeasure I, resulting in a B/C of **18.35**.

Table 5. Countermeasure I: Benefit-Cost Calculation by Crash Type

| \$ 238,400 | Average Cost/Crash (1/2013 through 2/2018 average weighting crash type) |
|--------------|---|
| \$ 2,018,084 | Value of Avoided Crashes, BENEFIT |
| \$ 110,000 | Value of Associated Cost, COST |
| 18.35 | Crash Type Benefit/Cost Ratio |

<u>Countermeasure 2: Construct Shoulder Princeton Road – Olive Creek Road, Turn Lanes on the Northbound</u> <u>Approach at Olive Creek Road</u>

The cost for Countermeasure 2 was estimated at \$1,164,390 in 2018 dollars with a projected life of 20 years. **Table 6** summarizes the benefit-cost calculations for the Countermeasure 2, resulting in a B/C of **1.40**.

Table 6. Countermeasure 2: Benefit-Cost Calculation by Crash Type

| Average Cost/Crash (1/2013 through 2/2018 average weighting crash type) | \$ 97,986 |
|---|--------------|
| Value of Avoided Crashes, BENEFIT | \$ 1,914,140 |
| Value of Associated Cost, COST | \$ 1,364,390 |
| Crash Type Benefit/Cost Ratio | 1.40 |

Systemic Improvements

According to the Federal Highway Administration (FHWA), "systemic" improvements focus on high-risk most serious crash types on the entire road system, not just at specific high-spot locations. This leads to widespread implementation of projects to reduce the potential for severe crashes. Due to the number of run off the road crashes, it is recommended that S. 68th Street in the study area be widened to a 28' top with rumble strips along the edge of the road and 4' turf shoulders should the road ever need to be repaved due to pavement conditions. It is further recommended that separate left turn lanes be included in S. 68th Street paving at all county road intersections where none exist today. In addition to Olive Creek Road, this would include the intersections of Martell Road, Princeton Road, and Pella Road.

Due the number of crashes involving student drivers on S. 68th Street, it is also recommended that educational programs like Drive Smart Nebraska be implemented at area high schools. These types of programs are committed to eliminating injuries and deaths on Nebraska roads.

08/30/18





The Cost...

Cost estimates were prepared for the operational, safety, and systemic improvements. Summaries are provided below for each improvement. All cost estimates were completed using 2018 unit costs.

Safety Improvements

| Improvement | 2018 Cost |
|--|--------------------|
| S. 68th St and Saltillo Rd – Intersection Warning System | \$ 99,500.00 |
| S. 68th St and Olive Creek Rd – NB Left and Right Turn Lanes | \$ 235,980.00 |
| S. 68th St and Olive Creek Rd – SB Left Turn Lane | \$ 133,760.00 |
| S. 68th St - Olive Creek Rd to Princeton Rd - Shoulders | \$ 1,164,390.00 |

Operational Improvements

| Improvement | 2018 Cost |
|---|------------------|
| S. 68th St and Saltillo Rd – Traffic Signal | \$ 176,500.00 |
| S. 68th St and Saltillo Rd – Roundabout | \$ 965,130.00 |
| S. 68th St and Roca Rd – Roundabout | \$ 788,970.00 |
| S. 68th St and Panama Rd – NB Right Turn Lane | \$ 130,210.00 |
| S. 68th St and Panama Rd – Roundabout | \$ 719,940.00 |
| S. 68th St and Princeton Rd – Turn Lanes | \$ 217,520.00 |
| S. 68th St and Princeton Rd – Traffic Signal | \$ 176,500.00 |
| S. 68th St and Princeton Rd – Roundabout | \$ 595,880.00 |
| S. 68th St and Norris HS Dr – Eastbound 2-Lane Approach | \$ 111,040.00 |
| S. 68th St and Norris HS Dr – Traffic Signal | \$ 176,500.00 |
| S. 68th St and Norris HS Dr – Roundabout | \$ 615,370.00 |

Systemic Improvements

| Improvement | 2018 Cost |
|---|-----------------|
| S. 68th St – 28' top with earth shoulders and rumble strips | \$ 9,803,640.00 |

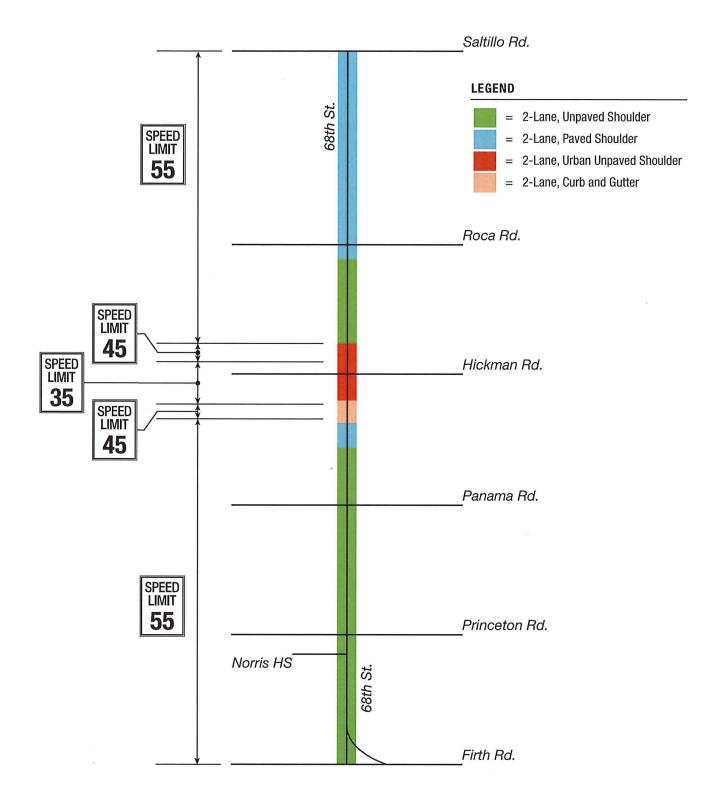
Saltillo Rd. **Vicinity Map** City of Lincoln [77] Roca Rd. Saltillo Rd. (43) 68th St. Roca Rd. Wagon Train Lake Stagecoach Lake Panama Rd. Princeton Rd. Stagecoach Lake 68th St. Norris HS Dr. Firth Rd. Panama Rd. (43) Princeton Rd. 68th St. Norris HS Firth Rd.

Study Corridor





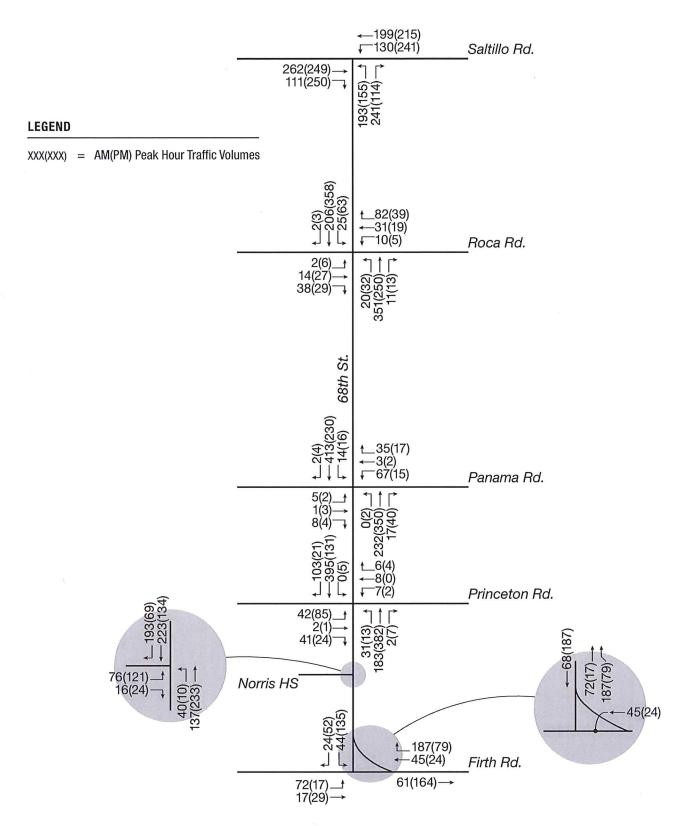






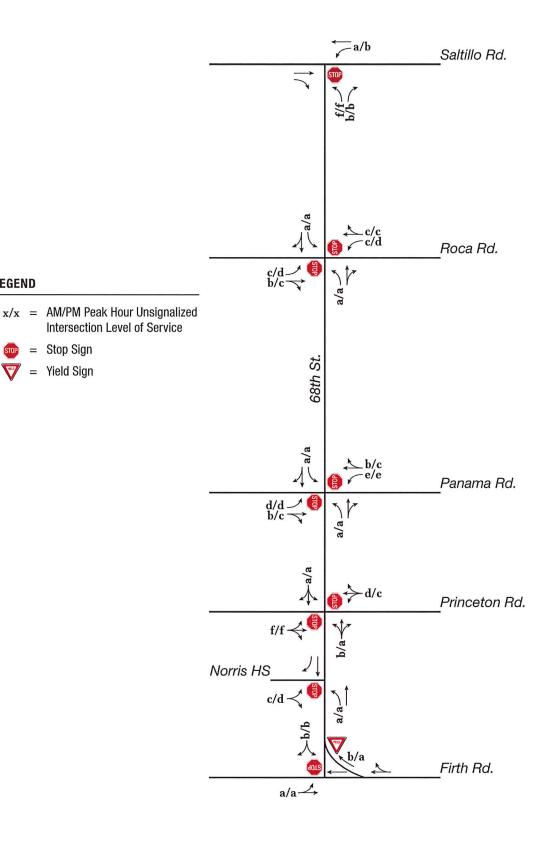










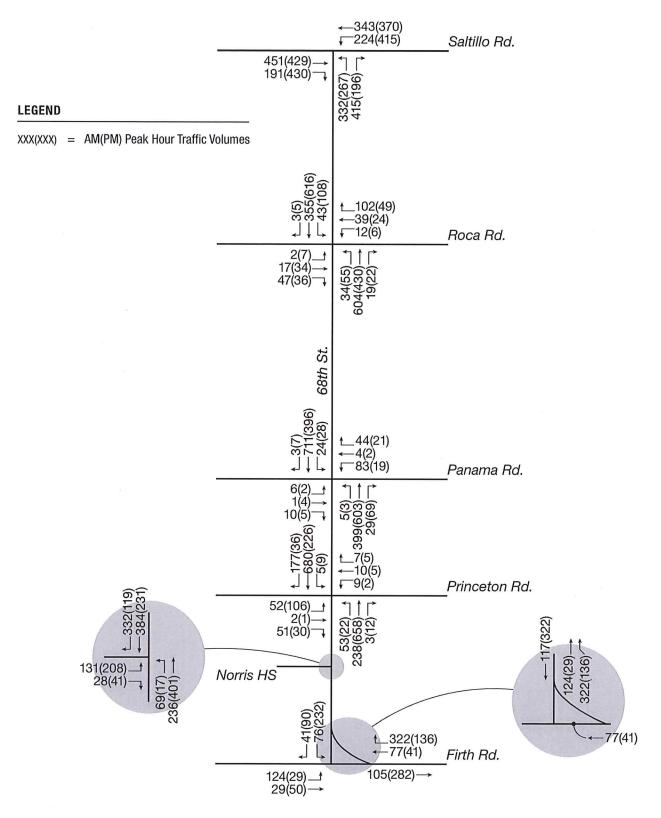






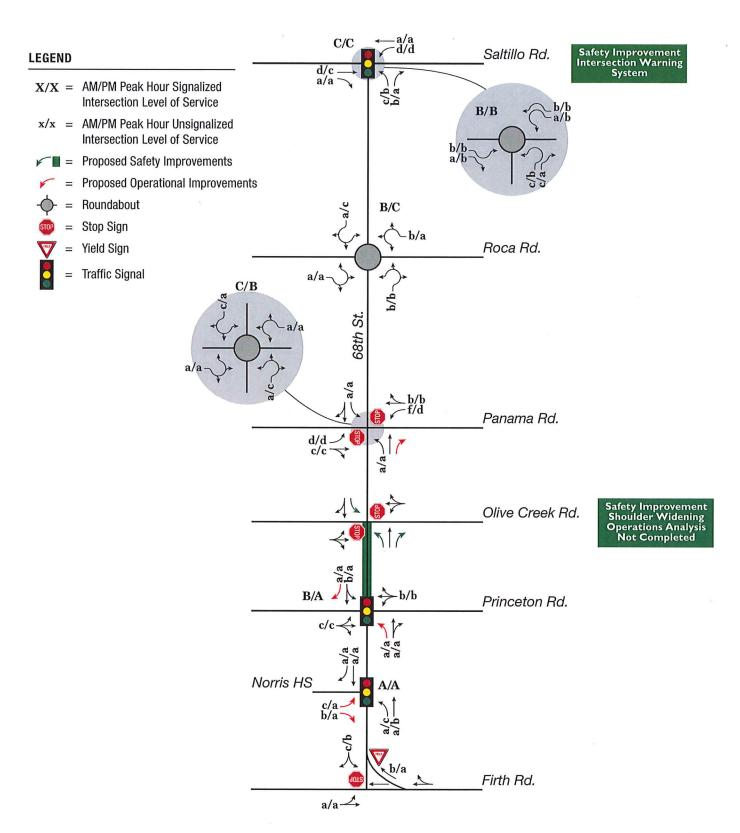
LEGEND

Stop Sign = Yield Sign













APPENDIX B

Public Involvement and the Planning Process

SUMMARY OF PUBLIC INPUT

Members of the Firth community were contacted on five separate occasions and asked to provide input.

Each stage of the planning process incorporated the public's input and built upon the previous stage:

Kickoff

Interview Script

Interviews/Culture Cards

Survey Questions

Survey Responses

Draft Future Land Use Map

Future Land Use Map Open House

Final Future Land Use Map

Comprehensive Plan

Kickoff

The plan kicked off with a meeting between the Consultant Team and members of the Firth Village Board and Planning Commission. Input received at the meeting was the basis of the questionnaire for the stakeholder and focus group interviews.

Interview Script

A full copy of the stakeholder and focus group script is included within this appendix.

Interviews

A total of 36 members of the Firth Community participated in a stakeholder or focus group interview:

Focus Groups:

- 1. Norris School-9 elementary students residing in/near Firth
- 2. Norris School-9 secondary students residing in/near Firth
- 3. Senior Coffee-6 members of the local senior center

Elementary students were asked to draw a picture of their favorite thing to do in Firth today and in the future. A copy of that artwork in included in this appendix document.

Stakeholders:

- 1. Jacob Hickey
- 2. Michael and Sara Hipps
- 3. Mark Starr
- 4. Pam Baker
- 5. Clint Watson
- 6. Larry and Janet Grosshans

- 7. Scott Papenhagen
- 8. Tammy Gering
- 9. Doug Doeschot
- 10. Jerry Lentfler
- 11. Karla Houfek
- 12. John Stratta

Culture Cards

Interview participants were asked to provide a description of the local culture.

| FIVE RULE | Culture is the feeling, the energy, the vibe in an environment. It is a com- bination of the people, resources and practices. |
|--|---|
| | escriptive words that ure of Firth to an outsider. |
| 1 | |
| 2 | |
| 3 | |
| Please check here if you this session about Firth. Include your name and | have other information that wasn't shared in I will contact you with a follow up phone call. phone number. Thank you! |
| Name | Phone |

Most common words used to describe the culture:


- 1. Safe
- 2. Affordable
- 3. Family
- 4. Friendly
- 5. Caring
- 6. Clean7. Small
- 8. Community
- 9. Nice
- 10. Religious

Creation of community survey questions

The community survey questionnaire was created based upon the responses generated by the interviews. A full copy of the community survey is included in this appendix document.

Survey Reponses

Immediately prior to updating the comprehensive plan, the Village completed a housing study. The community survey included questions that would inform the housing study and comprehensive plan. A postcard inviting community members were mailed directly to every Village of Firth utility customer and landowner within the one-mile ETJ.





A total of 54 respondents completed the community survey. Where applicable, those results were incorporated into the plan. The full results of the survey are included in this appendix document.

Draft Future Land Use (FLU) Map

In addition to the demographic and economic projections, the Future Land Use Map was drafted based upon the results of the community survey.

Future Land Use Map Open House

An invitation to a come-and-go open house was mailed to each utility customer and landowner within the one-mile ETJ. A copy of the invitation is included within this appendix document. Seven community members attended the open house and provided input on the draft FLU map.

Final Future Land Use Map

The Planning Commission and Village Board held a public meeting on the evening of the open house and, after making final changes to the draft FLU map, approved the FLU Map.

Comprehensive Plan

The comprehensive plan was written based upon the approved FLU Map. A public hearing to consider the Plan was held by the Planning Commission on June 25, 2019. A second public hearing was held by the Village Board on July 2, 2019.

FOCUS GROUPS

Scope: Five different groups divided and themed based on the demographic profile of Firth. Seven questions total to be explored and recorded for documentation. The information derived from these interviews will lead to the development of a housing and land use study in Firth, NE.

1. Structure and set up

- a. Explain the process
 - i. "Thank you for joining me today for this collaborative process. We will be discussing the community of Firth. I am a land/city planner. I have been contracted by the City to work on initial plans for development enabling Firth to grow and thrive into the future."
 - ii. "We have pens, paper, water and (candy or something) for you. Are you all comfortable? Do you know each other?"
 - iii. Explain where the restrooms are and any other logistical information.
 - iv. "We do ask that you store personal items under the table. If you have a cell phone with you we ask that you power it off or silence it and do not use it during this session."
 - v. "I am going to share some ideas and give you some scenarios and prompts to stimulate and encourage a good conversation."
 - vi. "I am here as your guide. For the most part I will observe and keep time in between asking some questions."
 - vii. "I encourage you to share ideas and opinions openly and to be positive and respectful when discussing each other's responses."
 - viii. "We do also ask that you don't share these questions and topics with others in the community as these interviews are ongoing."
 - ix. "As we go through this process, please feel free to stop me if there are any phrases or references that you are unsure of."
 - x. "Your participation in this project is voluntary. By being here, you are consenting to this interview and acknowledge there is no payment or incentive for your participation or responses."
 - xi. "This session will last about an hour is being recorded. However, all information is confidential and used only for the final report to guide our design team as we work with the City."
 - If asked about confidentiality, you can share: Recording is only for data analysis-report development accuracy. All tapes/digital information will only be stored and privately replayed in the UNK researcher's locked office and will be permanently destroyed upon project completion. Interviews and focus groups will be digitally recorded via portable electronic audio device. Names will NOT be correlated with comments without specific written permission for use of exact quote stating exactly when and where information will be displayed.
 - xii. "Do you have any questions for me?"

2. Identification

- a. "I know you all know each other, but I would like to get a little background. I want to take less than two minutes to state their name and share a little information; including where you live and how long you have lived in Firth."
- b. "I will give you an example... (then share your short intro). Okay, let's move on to the first person here." And everyone intros.

3. Questions

- a. Explain your experience with Firth. (may need probing question to get specific)
- b. What makes you proud to live in Firth?
- c. Describe your neighbors in Firth.
 - i. Tell me how you and your family are similar or different from your neighbors.
- d. Tell me about housing in Firth?



- e. If I loaned your my MAGIC wand to do one thing that would change or make your
 community better what would you do?
- f. When you think to the future, ten years down the road, what do you envision for Firth?
- g. Firth has seen private investment recently when it comes to residential growth. My job as a planner is to balance how public works impact private development and in turn how private development impacts public works. When you think about investment as time, money, infrastructure, human capital and education, what can the village of Firth do to engage the citizens and business community more through public investment?
- h. Why would you recommend Firth, NE to a potential new resident and/or business?
- 4. **Probing and clarifying questions following initial responses.** These are phrases or questions you might pose to drill down to specific information that will be easily interpreted when coding the data from the interviews.
 - a. What do you mean exactly?
 - b. How do you envision that happening?
 - c. How can that be accomplished?
 - d. Can you share an example?
 - e. If time allows, you can add "Any thoughts from the group on those answers?" when they finish responding to one of the key, initial questions.

5. Finish up

a. "Thank you so much for your participation. The last task is to complete the card (hand out the card – don't do this until the end otherwise it will distract them when answering the key questions).



Culture is the feeling, the energy, the vibe in an environment. It is a combination of the people, resources and practices.

Please list three descriptive words that represent the culture of Firth to an outsider.

| re | present the culture of Firt | th to an outsider. |
|----|---|---|
| 1 | | |
| | | |
| | | |
| | Please check here if you have other info this session about Firth. I will contact y Include your name and phone number. | ormation that wasn't shared in ou with a follow up phone call. Thank you! |
| | Name | Phone |
| | | |

STAKEHOLDER INTERVIEWS

Scope: Fourteen individual stakeholders identified for Firth. Ten key questions total to discussed and recorded for documentation. The information derived from these interviews will lead to the development of potential community projects in Firth, NE.

1. Structure and set up

- a. Picture of the group in beginning and during the focus group.
- b. Explain the process
 - i. "Thank you for joining me today for this interview. We will be discussing the village of Firth. I have been contracted by the community to work on initial plans for development enabling Firth to grow and thrive into the future."
 - ii. "You are a key stakeholder in Firth. I am going to ask you some questions about this area. I will give you the perspective to consider when answering if it differs from your personal vantage point."
 - iii. "We do also ask that you don't share these questions and topics with others in the community as these interviews are ongoing."
 - iv. "As we go through this process, please feel free to stop me if there are any phrases or references that you are unsure of."
 - v. "Your participation in this project is voluntary. By being here, you are consenting to this interview and acknowledge there is no payment or incentive for your participation or responses."
 - vi. "This session will last about 30 minutes and is being recorded. However, all information is confidential and used only for the final report to guide our design team as we work with the community."
 - 1. If asked about confidentiality, you can share: Recording is only for data analysis-report development accuracy. All tapes/digital information will only be stored and privately replayed in the UNK researcher's locked office and will be permanently destroyed upon project completion. Interviews and focus groups will be digitally recorded via portable electronic audio device. Names will NOT be correlated with comments without specific written permission for use of exact quote stating exactly when and where information will be displayed.
 - vii. "Do you have any questions for me?"

2. Identification

- a. "Please state their name and share a little information; including your experience with Firth."
- **3.** Questions (follow up responses to answers are included on some questions keep in this order)
 - a. What makes you proud about living/working in Firth?
 - b. Please describe your neighbors?
 - c. There are many suburbs to the metro areas, why did you choose Firth to live/have business?
 - i. What do you hope stays the same for the future?

d. If I loaned your my **MAGIC** wand to do one thing that would change or make your community better – what would you do?

½ way

- e. When you think to the future, ten years down the road, what do you envision for Firth?
- f. Tell me about housing in Firth?
- g. Give me three descriptive words that represent the culture of Firth to an outsider.
 - i. Culture is the feeling, the energy, the vibe in an environment. It is a combination of the people, resources and practices.
- h. Firth has seen private investment recently when it comes to residential growth. My job as a planner is to balance how public works impact private development and in turn how private development impacts public works. When you think about investment as time, money, infrastructure, human capital and education, what can the village of Firth do to engage the citizens and business community more through public investment?
- i. Community planning includes meeting the needs of businesses which include the following:

Accessibility: capital and markets Capability: quality workforce

Stability: predictable regulations and community development How do you feel these needs are being met for the business community in Firth?


- j. Why would you recommend Firth, NE to a potential new resident and/or business?
- k. BONUS QUESTION: If you were just opening your business or relocating from another location, would you locate your business in Firth, NE? Why?
- 4. **Probing and clarifying questions following initial responses.** These are phrases or questions you might pose to drill down to specific information that will be easily interpreted when coding the data from the interviews.
 - a. What do you mean exactly?
 - b. How do you envision that?
 - c. How can that be accomplished?
 - d. If time allows, you can add "Any thoughts from the group on those answers?" when they finish responding to one of the key, initial questions.

5. Finish up


"Thank you so much for your participation. Do you have any other comments or questions for me?"

Bella Cooper (Not tosize church


trinity Becher 12



Maila 10

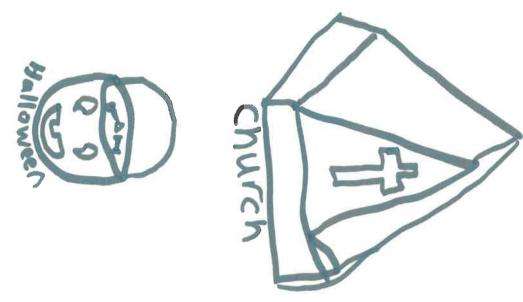



ガイナ




Brooks, 12




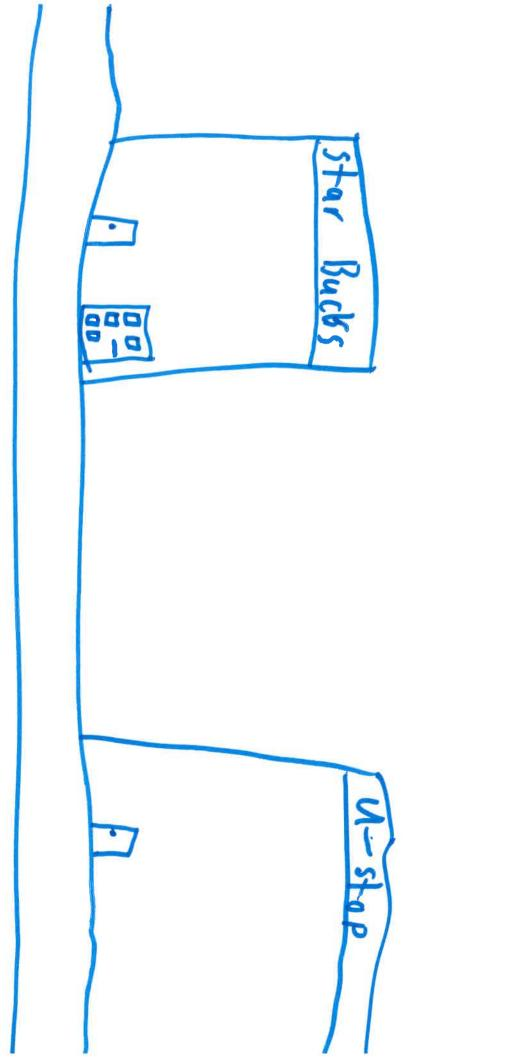






Augn Oson Age 12





manne men

Bella Cooper (2628)

Trinity Becner 田 Starbucks 12 U-5708 Fires 2028

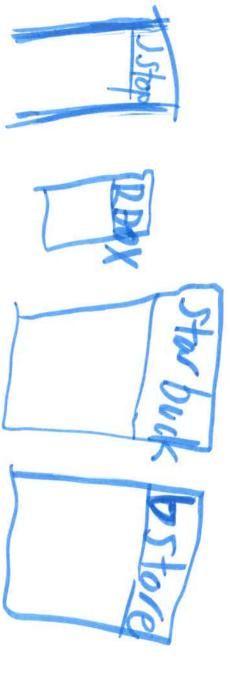
Maila Brown


Star bucks

Juile-Stor

U-Stap

一





Brooks, 12

Firth-10 years

Church

700000

Walmort

Allie Morrison 12 years old



COMMUNITY RESOURCES/FACILITIES

Please **rate** the following on how <u>satisfied</u> you are 3. Somewhat with each one in general.

| with each one in general. | | | | | | |
|--------------------------------|-------------------|-----------------------|----------------------|------------------------------------|---------|--|
| | O = NO Opinion | LEXTERNAL Dissatisfie | Gornewi Dissatisf | lat Jed Jewi Sonewi Satisfie | d Exter | |
| Law Enforcement | 0 | 1 | 2 | 3 | 4 | |
| Fire Protection | | 1 | 2 | 3 | 4 | |
| Ambulance squad | 0 | 1 | 2 | 3 | 4 | |
| Library facilities | 0 | 1 | 2 | 3 | 4 | |
| Library services | | 1 | 2 | 3 | 4 | |
| Medical facilities | 0 | 1 | 2 | 3 | 4 | |
| Medical services | 0 | 1 | 2 | 3 | 4 | |
| Parks & Recreation facilities | 0 | 1 | 2 | 3 | 4 | |
| Building code enforcement | 0 | 1 | 2 | 3 | 4 | |
| Zoning regulations enforcement | | 1 | 2 | 3 | 4 | |
| Nuisance code enforcement | 0 | 1 | 2 | 3 | 4 | |
| City-wide street lighting | 0 | 1 | 2 | 3 | 4 | |
| Natural gas service | 0 | 1 | 2 | 3 | 4 | |
| Domestic water | 0 | 1 | 2 | 3 | 4 | |
| Sanitary sewer system | 0 | 1 | 2 | 3 | 4 | |
| Educational facilities | 0 | 1 | 2 | 3 | 4 | |
| Access to recycling services | 0 | 1 | 2 | 3 | 4 | |
| Trash disposal service | 0 | 1 | 2 | 3 | 4 | |

QUALITY OF LIFE FACTORS

Please rate how satisfied you are with these general quality of life values while living in Firth.

| 23 | Not ed | Merred | Jersey |
|--|--------------|---------------------|-------------|
| \$0 \$\ | Noted Lished | Satisfied Satisfied | 3 Satisfied |
| Health | 1 | 2 | 2 |
| (access to resources for care, medicines, treatments, nutrition and therapy) | Τ. | | 5 |
| Safety | 1 | 2 | 3 |
| (feeling comfortable, protected in a secure, stable environment with acceptable shelter) | т. | | 0 |
| Food Security | 1 | 2 | 3 |
| (access to nutrition, variety and options for groceries and dining) | T | 2 | 3 |
| Business Opportunity | 1 | 0 | 2 |
| (ability to work, own a business or make a living) | 1 | | 3 |
| Education | 1 | 2 | 3 |
| (access to institutional education & support services like libraries and museums) | 1 | 4 | 5 |
| Religion (access to spiritual services, freedoms and congregation) | 1 | 2 | 3 |
| Wealth (opportunity to afford necessities in life and ability to save for future) | 1 | 2 | 3 |
| Community | 1 | 0 | 2 |
| (being connected and aware of neighbors, organizations and services) | 1 | | 3 |
| Relationships | 1 | 2 | 3 |
| (being near & involved with loved ones on a regular basis & ability to meet new people) | 1 | | 5 |

Thank you for your response. If you have any questions or concerns regarding the Firth Community Plan or this questionaire, please contact Bobbi Pettit at FIVE RULE Rural Planning at (308) 224-4653 or bobbi@fiveruleplanning.com.

Your input is valuable and appreciated.



RURAL PLANNING

On behalf of the Village of Firth, Olsson has partnered with FIVE RULE Rural Planning to assist with an area housing and comprehensive plan update. Your input is needed.

The city will evaluate input from Firth citizens as well as stakeholder and focus group data to conduct this study and gather usable results to be incorporated into a community plan. Please complete this survey to share your opinions. Your participation in this survey is voluntary and all responses are anonymous and confidential.

Research conducted in partnership with:



| GENERAL INFORMAT | ION |
|----------------------------|--|
| Age: | |
| O Under 19 | 45-54 |
| O 19-24 | O 55-64 |
| O 25-34 | O 65-74 |
| 35-44 | ○ 75+ |
| Gender: | |
| ○ Male | ○ Female |
| ○ Transgender | Opo not identify a male, female or transgender |
| How long have you live | ed in the Firth area? |
| (within a one-mile radius) | |
| C Less than one year | ○ 3-4 years |
| 1-2 years | ○ 11-15 years |
| 5-10 years | ◯ 25+ years |
| 16-24 years | I don't live in the Firth area |



Be sure to completely answer each question for the survey response to be valid.

Please fill in circles like this:

| _ |
|--------|
| \sim |
| OAT |
| L.Y. |
| |

0/

| GENERAL INFORMATION - con't | TRANPORTATIO | <u>N</u> | | | | |
|--|---|------------|---------|--|-----------------------------|----------------|
| Select the description of where you live: | Please rate the follow | | | | | |
| ◯ Inside of Firth city limits | meets the needs of t | ne Firt | n com | munity | /. at | a ^t |
| Within one mile of Firth city limits | | Non | rtreme | is somewhat will be a somewhat with the somewhat | lat die Somewi Adeque | ste i |
| More than one mile outside of Firth city limits | | Opinion, | Inadedu | 2 made | 3 Adedi | D _k |
| Do you own or rent residential property in Firth: | Sidewalks in Firth | 0 | 1 | 2 | 3 | |
| Own Rent | Hike/Bike trail in and | 0 | 1 | 2 | 3 | |
| How far is your commute to work from the Firth area? | around Firth Overall street system within Firth | 0 | 1 | 2 | 3 | 2 |
| I don't commute, I work in Firth | Road System (one mile radius | s) (| 1 | 2 | 3 | |
| 2-5 miles 6-15 miles | | 0 | | | J | |
| 16-25 miles 26+ miles | <u>HOUSING</u> | | | | | |
| I don't work a job outside of the home | Please rate the follow | | | | | |
| Where do you commute to work? | options are to suppor | ī | ive gro | 1 | | |
| I don't commute, I work in Firth | Single-family homes available for purchase in village limits | 0 | 1 | 2 | 3 | 4 |
| I don't work a job outside of the home | Single-family homes available for purchase outside of village limits | | 1 | 2 | 3 | 4 |
| Lincoln metro area | Single-family homes available for rent in village limits | 0 | 1 | 2 | 3 | 4 |
| Omaha metro area | Single-family homes available for rent outside of village limits | 0 | 1 | 2 | 3 | 4 |
| Other | Apartments or condos available to | 0 | 1 | 2 | 3 | |
| CONCEPTUAL VALUES | purchase Apartments or condos available | 0 | 1 | 2 | 3 | |
| Below are community values that contribute to the im- | to rent Housing for elderly or disabled | 0 | + - | 2 | 3 | |
| values are the most important by ranking them in order. (#1 is most important). Recreation (spaces and programs to encourage activity for citizens and visitors) Safety (reducing potential hazards and low crime rates) | COMMUNITY AP: Please rate the follow in general. | ing on | how | - satisfie | d you sted 3 - Satisfie | are |
| Accessibilty (location and proximity to resources while staying in a rural setting) | | 0,060, | Disse | 2" | 3/ 1 | |
| Business Diversity (various and additional businesses to increase activity) | Community as a whole | 0 | 1 | 2 | 3 | 4 |
| Education (high-quality public school options for K-12 students) Tourism (make visitors aware and want to visit Firth) | The highway entrance(s) to town | 0 | 1 | 2 | 3 | 4 |
| Beautification (improving the appearance of buildings, sidewalks and streets) | The residential areas | 0 | 1 | 2 | 3 | 4 |
| Community (knowing neighbors, friendliness and awareness of people & activites) | Vacant houses | 0 | 1 | 2 | 3 | 4 |
| Other | Vacant lots | 0 | 1 | 2 | 3 | 4 |
| QUALITY OF LIFE FACTORS | Downtown business district | 0 | 1 | 2 | 3 | 4 |
| Below are factors that contribute to the quality of life in general. Please indicate which factors are the <u>most important</u> by ranking them in order. (#1 is most important). Health (access to resources for care, medicines, treatments, nutrition and therapy) | List the top three reaso | | | , | | |
| Safety (feeling comfortable, protected in a secure, stable environment with acceptable shelter) | 2) 3) | | | | | |
| Food Security (access to nutrition, variety and options for groceries and dining) | | | | | | |
| Business Opportunity (ability to work or own a business or make a living) | List the most importan | t chang | e neede | ed in Fi | rth: | |
| Education (access to institutional education & support services like libraries and museums) | | | | | | . <u>-</u> |
| Religion (access to spiritual services, freedoms and congregation) | | _ _ | | | | |

 $Wealth \ \ ({\rm opportunity} \ to \ {\rm afford} \ {\rm necessities} \ {\rm in} \ {\rm life} \ {\rm and} \ {\rm ability} \ to \ {\rm save} \ {\rm for} \ {\rm future})$ Community (being connected and aware of neighbors, organizations and services)

(being near & involved with loved ones on a regular basis & ability to meet new people)

Relationships

Other

ION

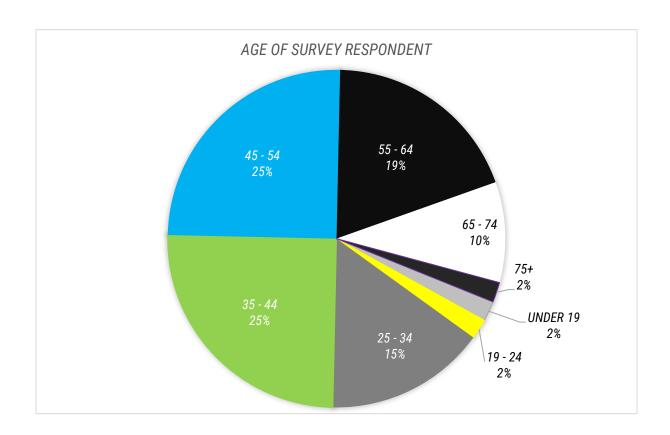
| Please rate the followineets the needs of the | s Éirth | comn | | • | | lely late |
|--|---------|------|---|---|---|--------------|
| Sidewalks in Firth | 0 | 1 | 2 | 3 | 4 | |
| Hike/Bike trail in and around Firth | 0 | 1 | 2 | 3 | 4 | |
| Overall street system | | | | | | |

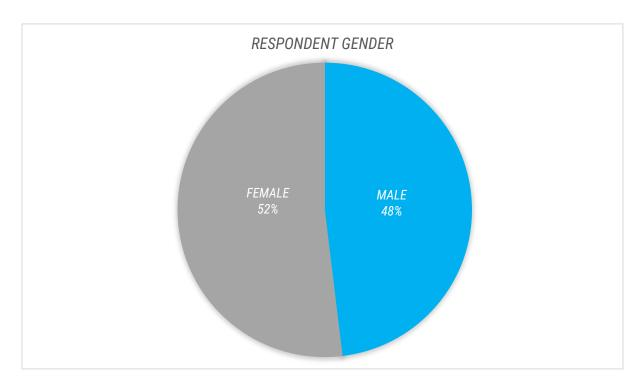
| Single-family homes available for purchase in village limits | 0 | 1 | 2 | 3 | 4 |
|--|---|---|---|---|---|
| Single-family homes available for purchase outside of village limits | 0 | 1 | 2 | 3 | 4 |
| Single-family homes available for rent in village limits | 0 | 1 | 2 | 3 | 4 |
| Single-family homes available for rent outside of village limits | 0 | 1 | 2 | 3 | 4 |
| Apartments or condos available to purchase | 0 | 1 | 2 | 3 | 4 |
| Apartments or condos available to rent | 0 | 1 | 2 | 3 | 4 |
| Housing for elderly or disabled population | 0 | 1 | 2 | 3 | 4 |

<u>APPEARANCE</u>

| in general. | | 26 | EH3 | isfied (| ed emel |
|------------------------------------|-----------|------------|------------|----------|-------------|
| | 0 = NO in | ion Extrem | and Disser | atisfied | ed Extremel |
| Community as a whole | 0 | 1 | 2 | 3 | 4 |
| The highway entrance(s) to town | 0 | 1 | 2 | 3 | 4 |
| The residential areas | 0 | 1 | 2 | 3 | 4 |
| Vacant houses | 0 | 1 | 2 | 3 | 4 |
| Vacant lots | 0 | 1 | 2 | 3 | 4 |
| Downtown business district | 0 | 1 | 2 | 3 | 4 |

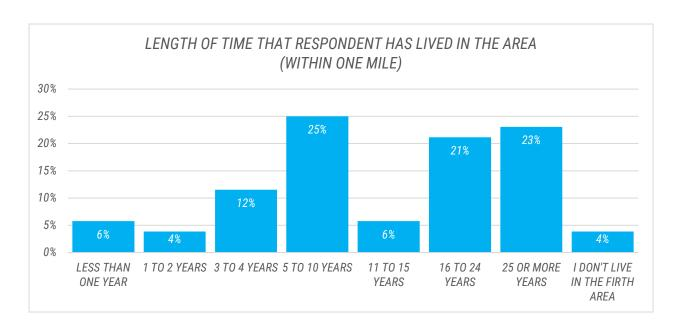
| district | U | Т | | 3 | 4 |
|---|---------|----------|----------|-----------|-------------|
| List the top three reas | ons you | ı curren | tly live | or worl | k in Firth: |
| 1) | | | | | |
| 2) | | | | | |
| 3) | | | | | |
| List the most importa | | | | | |
| What comments or su future of Firth? | ggestio | ns do yo | ou have | e in rega | ard to the |
| | | | | | |

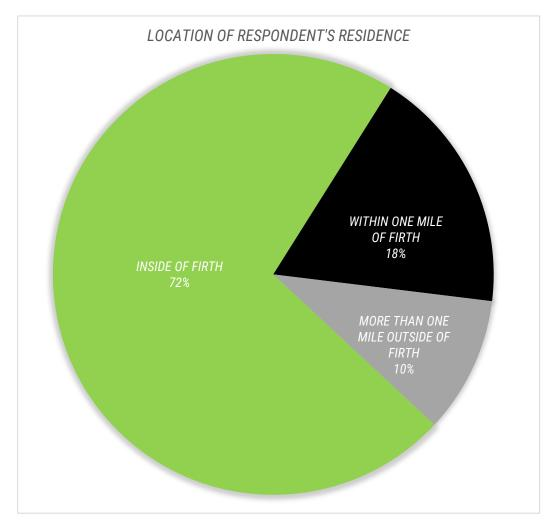






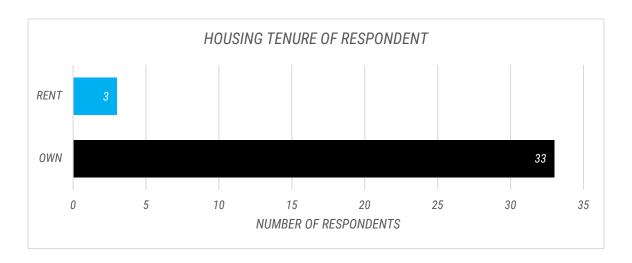


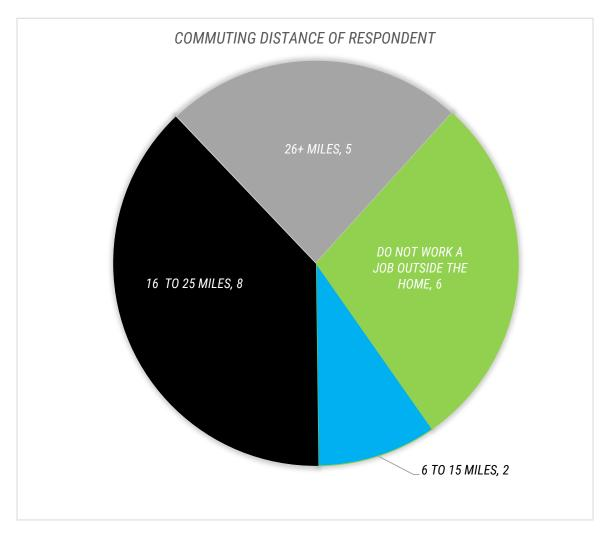






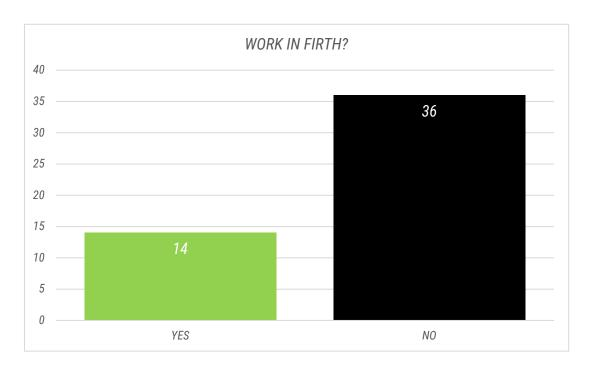


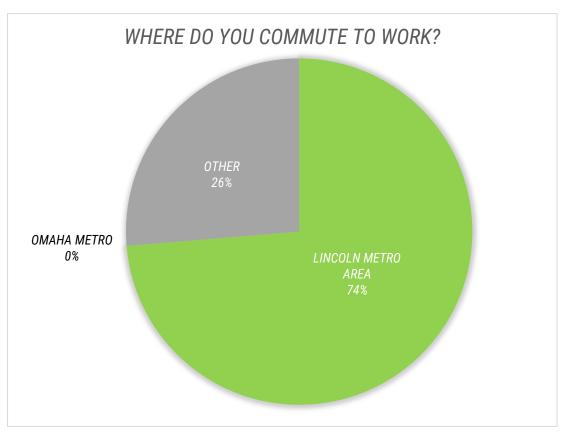






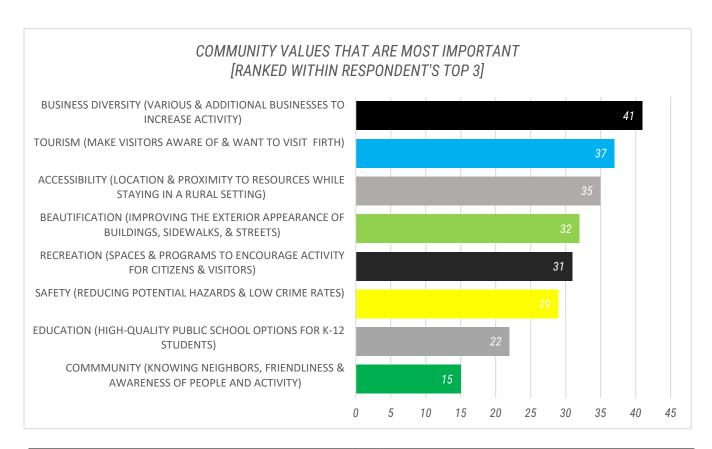










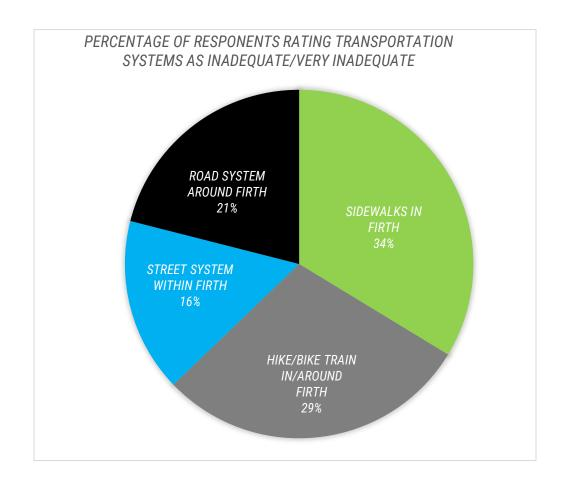


| QUALITY OF LIFE FACTORS COMPARISON(MOST IMPORTANT TO LEAST IMPORTANT) | |
|---|--------------------------------|
| MOST IMPORTANT PERSONALLY | LEVEL OF SATISFACTION IN FIRTH |
| SAFETY | RELIGION |
| HEALTH | SAFETY |
| BUSINESS OPPORTUNITIES | RELATIONSHIPS |
| RELATIONSHIPS | EDUCATION |
| FOOD SECURITY | COMMUNITY |
| COMMUNITY | BUSINESS OPPORTUNITIES |
| WEALTH | WEALTH |
| RELIGION | FOOD SECURITY |
| EDUCATION | HEALTH |



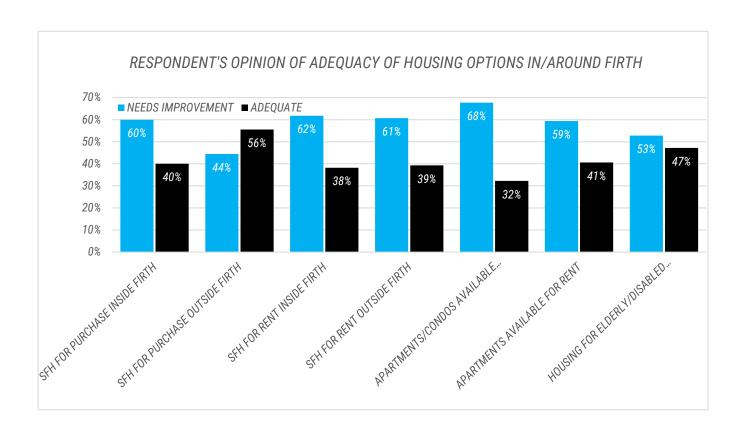


| QUALITY OF LIFE FACTORS COMPARISON (MOST IMPORTANT TO LEAST IMPORTANT) | |
|--|--------------------------------|
| MOST IMPORTANT PERSONALLY | LEVEL OF SATISFACTION IN FIRTH |
| SAFETY | RELIGION |
| HEALTH | SAFETY |
| BUSINESS OPPORTUNITIES | RELATIONSHIPS |
| RELATIONSHIPS | EDUCATION |
| FOOD SECURITY | COMMUNITY |
| | |
| COMMUNITY | BUSINESS OPPORTUNITIES |
| WEALTH | WEALTH |
| RELIGION | FOOD SECURITY |
| EDUCATION | HEALTH |





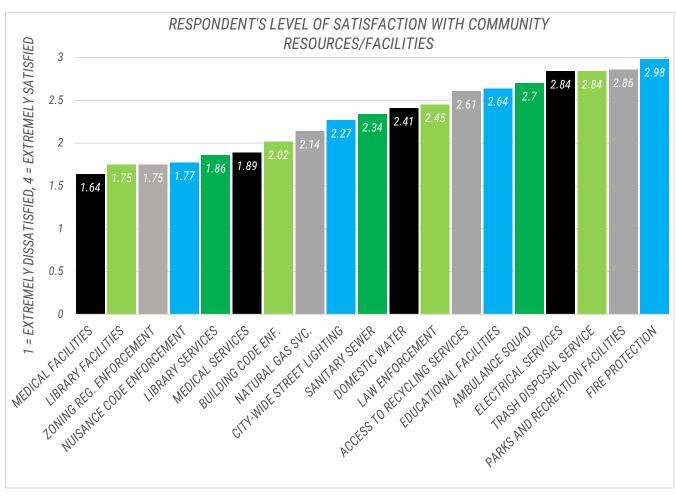
















OPEN ENDED SURVEY QUESTIONS

LIST THE TOP 3 REASONS YOU LIVE/WORK IN FIRTH:





LIST THE MOST IMPORTANT CHANGE NEEDED IN FIRTH:







WHAT COMMENTS OR SUGGESTIONS DO YOU HAVE IN REGARD TO THE FUTURE OF FIRTH?













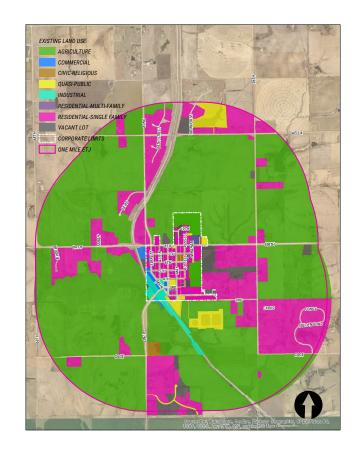
WHAT'S GOING ON?

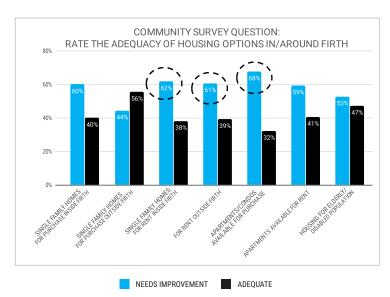
The Village of Firth has partnered with Olsson and FIVE RULE Rural Planning to complete a housing study and comprehensive plan update.

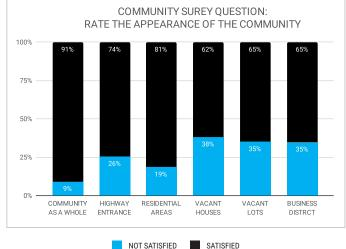
In order to complete these planning projects, the Consultant Team has gathered information in the form of public input (stakeholder and focus group interviews and a community wide survey), quantitative data (population and economic information), and the creation of an existing land use inventory.

The housing study was completed in January 2019. In order to now finish the comprehensive plan, the Firth Village Planning Commission and Village Board must agree on a Future Land Use Map that represents the Village's goals for community growth and development over the next 10 years.

The Commission and Board are asking for your input as to how you see the Existing Land Use Map (shown in this flyer) evolving into a Future Land Use Map.







With the exception of Single Family Homes (SFH) for purchase outside the Village, respondents felt that all types of housing options offered were in need of improvement. Respondents were least satisfied with housing rental options.

JOIN US

THE CONSULTANT TEAM IS HOSTING A FUTURE LAND USE OPEN HOUSE

WHEN TUESDAY, APRIL 9

WHERE FIRTH COMMUNITY ROOM 311 NEMAHA, FIRTH, NE

AGENDA

10:00 AM-12:00 PM

Visit personally with the consultant about your vision for the Future of Firth.

12:15 PM-1:30 PM

Presentation regarding the planning process to date and and the purpose of the Future Land Use Map and Comprehensive Plan

1:30 PM-5:00 PM

Visit personally with the consultant about your vision for the Future of Firth.

5:30 PM-6:45 PM

Presentation regarding the planning process to date and and the purpose of the Future Land Use Map and Comprehensive Plan



FIRTH COMPRENSIVE PLAN 2019-2030

Firth, Nebraska; 2019

July 2019

Olsson Project No. 018-2559